Planning for Biodiversity Conservation



Nava Tabak Habitat mapping coordinator Hudsonia Ltd







General conservation guidelines

Protect large undeveloped areas

Preserve links between habitats

Preserve natural disturbance processes

Encourage development of previously altered land

Cluster residential development

Preserve farmland potential

Biological diversity

Biological diversity is the variation in nature at all scales: genes, species, biological communities, and ecosystems.






Habitats/natural communities

Habitat: all the biotic and abiotic components that make up the environment where an organism or community occurs.

Effective biodiversity conservation focuses on

- species,
- their habitats, and
- the landscapes that support those habitats.

Habitat diversity is a good surrogate for species diversity.



Habitats/natural communities



- New York Natural Heritage Program: Important Areas Maps
 - Important areas for rare species and communities
 - Based on known records (no systematic evaluation)



- New York Natural Heritage Program: Important Areas Maps
- State (DEC) and federal (NWI) wetlands and floodplain maps

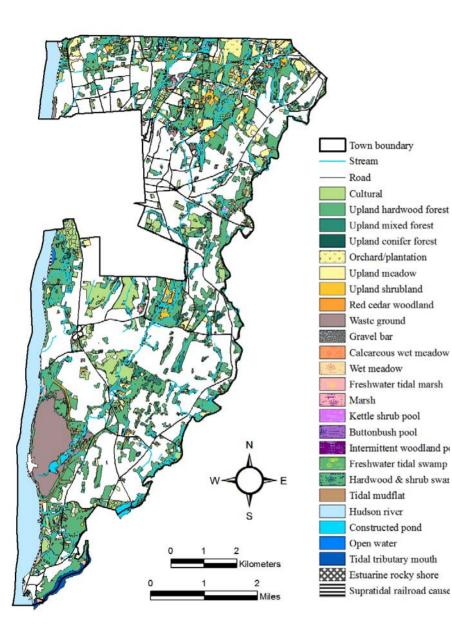


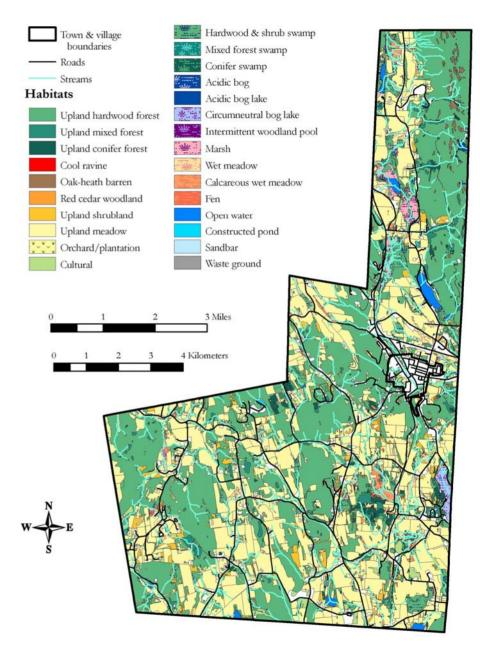
- New York Natural Heritage Program: Important Areas Maps
- State (DEC) and federal (NWI) wetlands and floodplain maps
- Environmental reviews/assessments for individual sites
 - Protocols vary
 - Objectivity

- New York Natural Heritage Program: Important Areas Maps
- State (DEC) and federal (NWI) wetlands and floodplain maps
- Environmental reviews/assessments for individual sites
- Natural Resources Inventory (NRI)
 Slopes, geology, soils, protected open space, agriculture, recreational areas, national land cover map, etc...

- New York Natural Heritage Program: Important Areas Maps
- State (DEC) and federal (NWI) wetlands and floodplain maps
- Environmental reviews/assessments for individual sites
- Natural Resources Inventory (NRI)

Ideal: A comprehensive and systematic biodiversity assessment detailed enough for planning at the local level, but with a landscape perspective.





Establishing priorities



- Rare or declining habitats
- Habitats that support rare or declining species
- High-quality examples of common habitats

Priority habitat types in our region

- Extensive forests
- Extensive meadows
- Intermittent woodland pools
- Fens
- Crest, ledge, and talus
- Oak-heath barrens
- Wetland complexes
- Intermittent and perennial streams





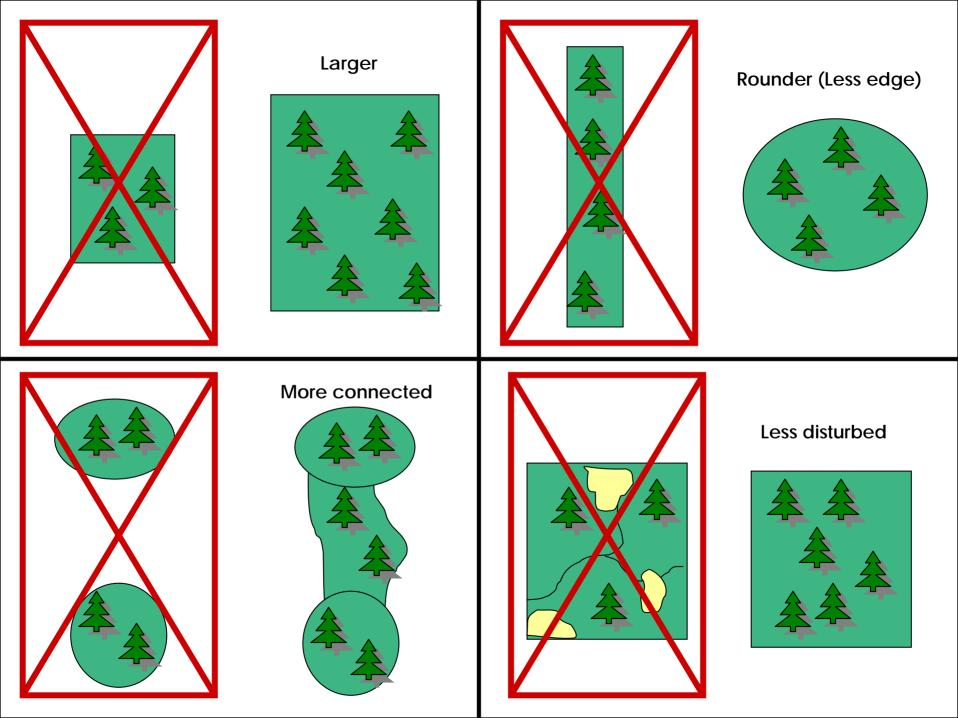
Establishing priorities

Which habitat occurrences should be protected? Establish priorities based on relevant criteria:

- rarity contiguity viability
- quality distribution

For some habitats, additional important criteria include:

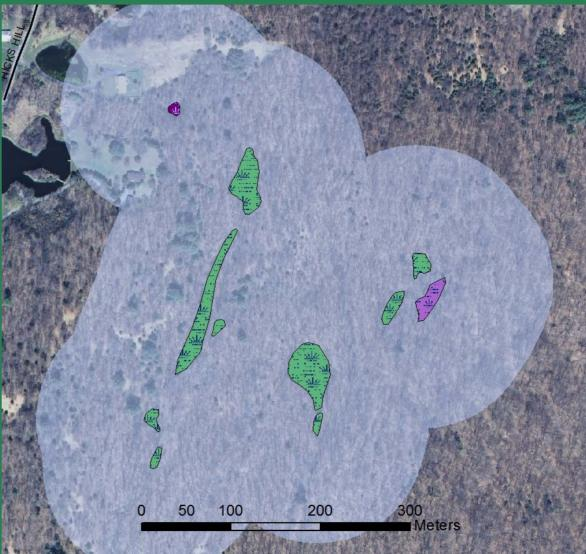
- age (e.g., forests and wetlands)
- size (e.g., forests, swamps, meadows, marshes)



Habitat complexes

Spotted Turtle





• Large forests: avoid fragmentation








• Large meadows: avoid fragmentation



• Perennial streams: protect shoreline and adjacent areas






- Wetland complexes: protect intervening uplands
- Intermittent woodland pools: protect pool and surrounding upland forest





Buffers and conservation zones

- Purpose of buffer and conservation zones
- How are they designated?



Conservation Zones

- Rare or important habitats
- Identify focal animal (or group)
- Establish a Conservation Zone based on the animal's requirements

Intermittent woodland pool



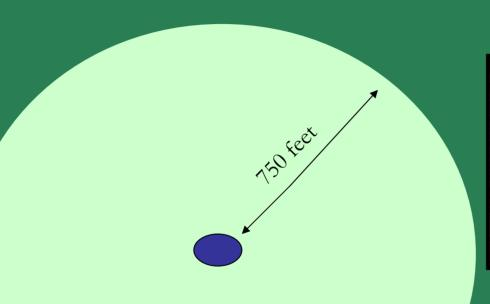




Surrounding forest needed for survival (from scientific literature): 750 ft

Conservation Zone: 750-foot radius from each pool

Conservation Zones



Pool-breeding amphibians

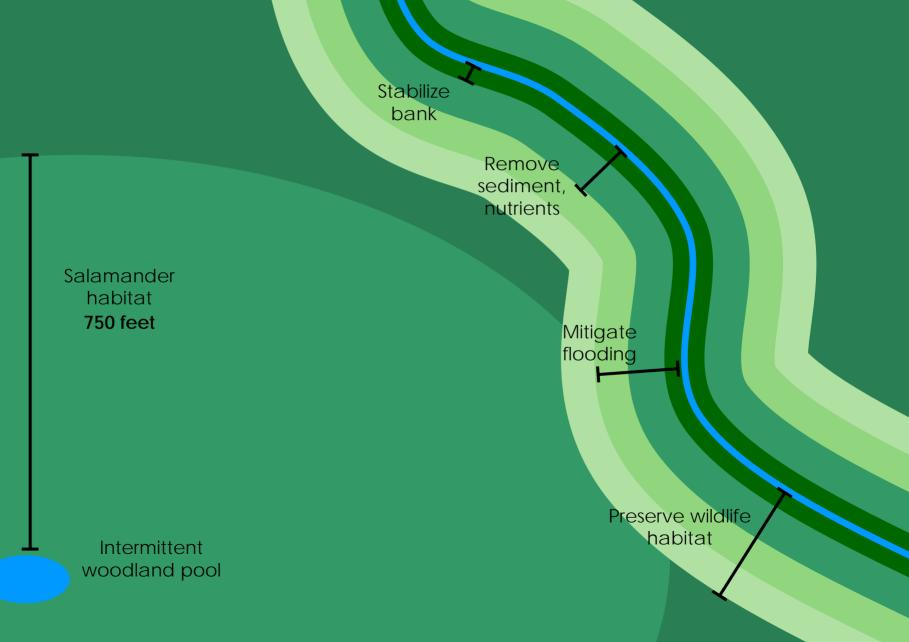


- Minimize new road construction
- Maintain pool water quality and quantity
- Avoid creating stormwater detention basins/ artificial depressions
- Modify pitfall hazards
- Schedule construction outside peak amphibian movement period

Conservation Zone:

750-ft radius from each intermittent woodland pool

Conservation Zones



Using habitat information



- Town-wide planning
- Resource for landowners and land trusts
- Review of site-specific proposals

Using habitat information



- Town-wide planning
- Resource for landowners and land trusts
- Review of site-specific proposals

Site specific proposals

I. Which priority habitats are on and near the site?

2. What are the conservation zones and/or conservation guidelines for each?

3. Can the proposal can be designed or modified to minimize impacts on these habitats?

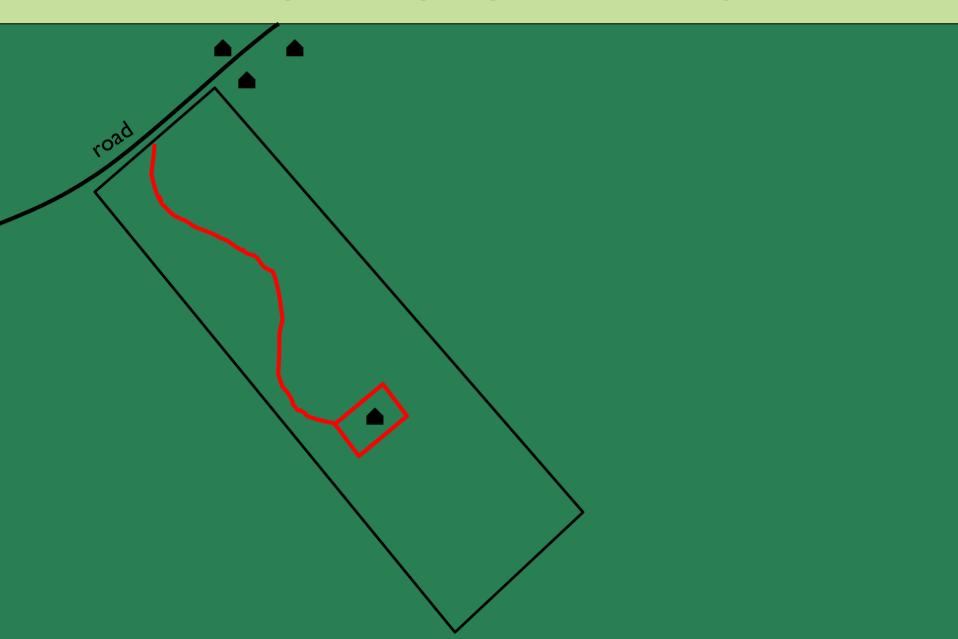


Site specific proposals

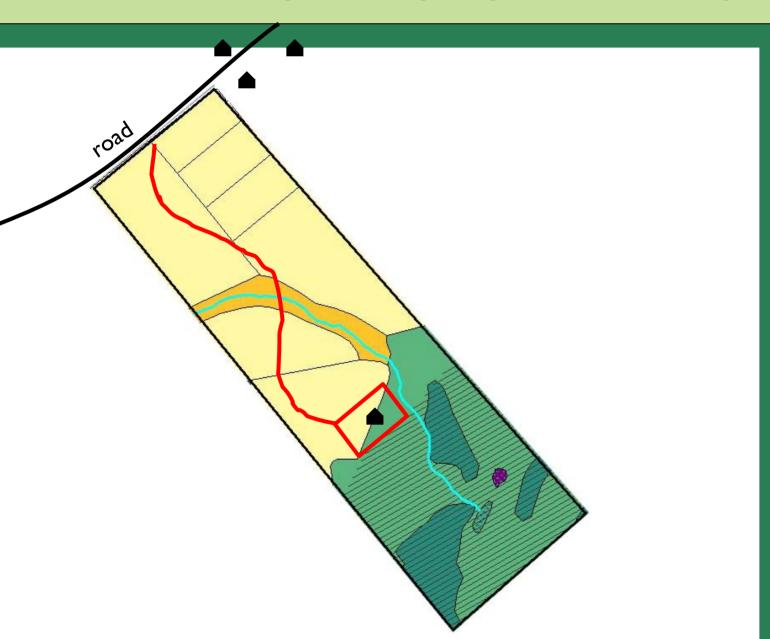
- I. Which priority habitats are on and near the site?
 - Environmental Assessment Forms
 - Scoping for Environmental Impact Statements



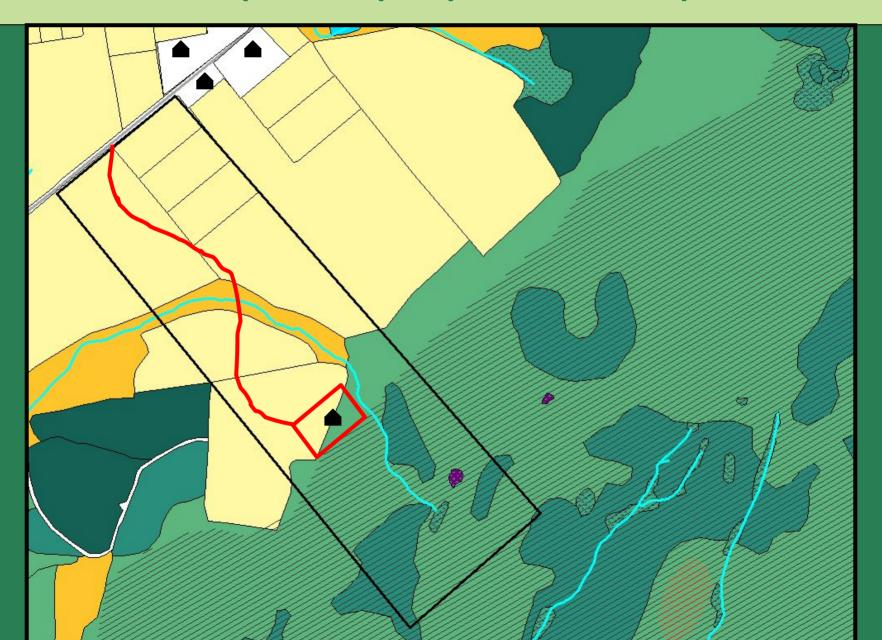
Site specific proposal- example



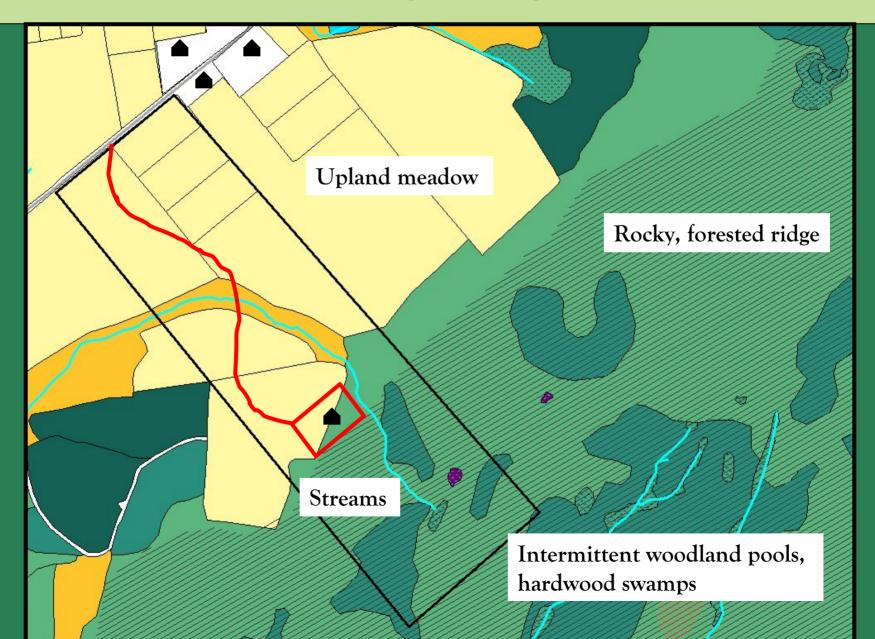
Site specific proposal- example



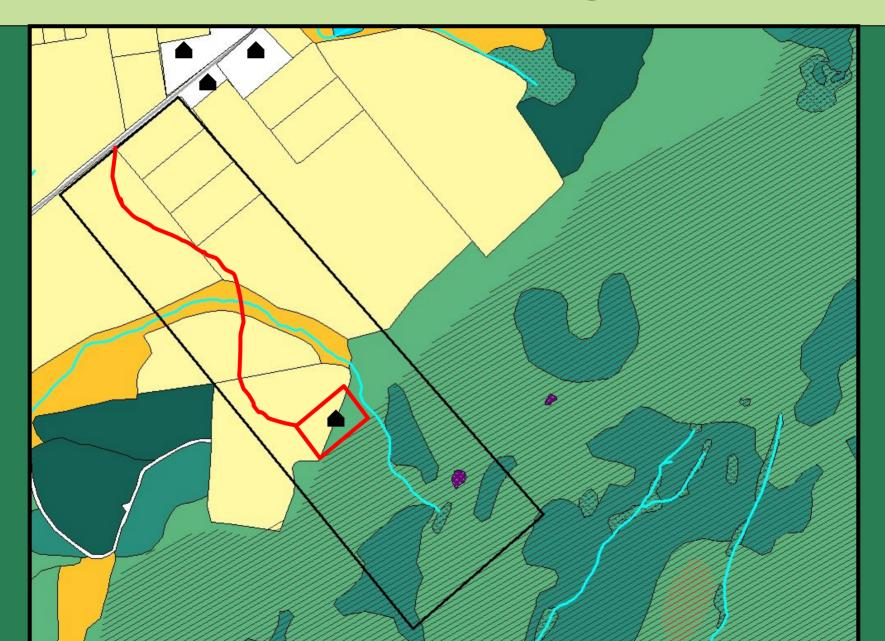
Site specific proposal- example



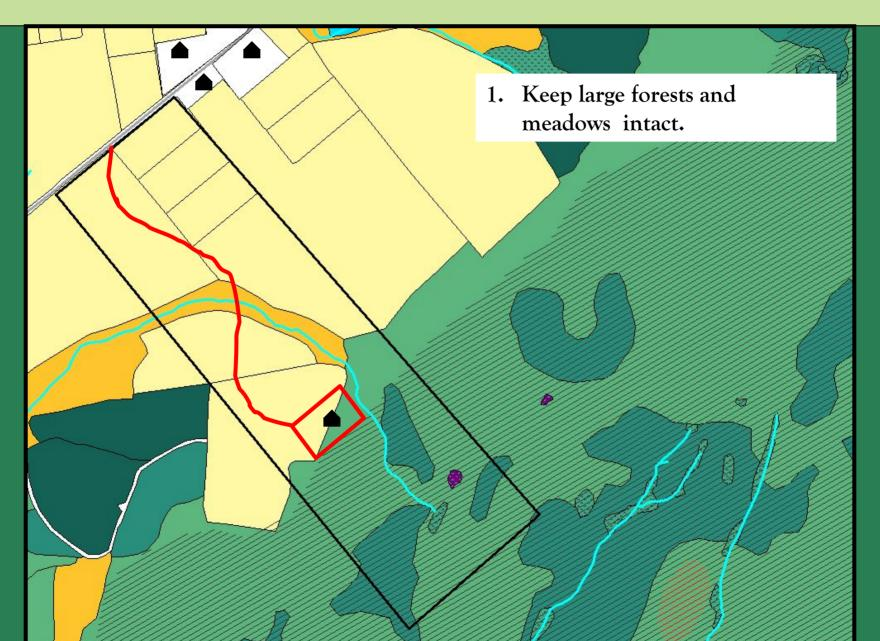
I. Are there priority habitats?



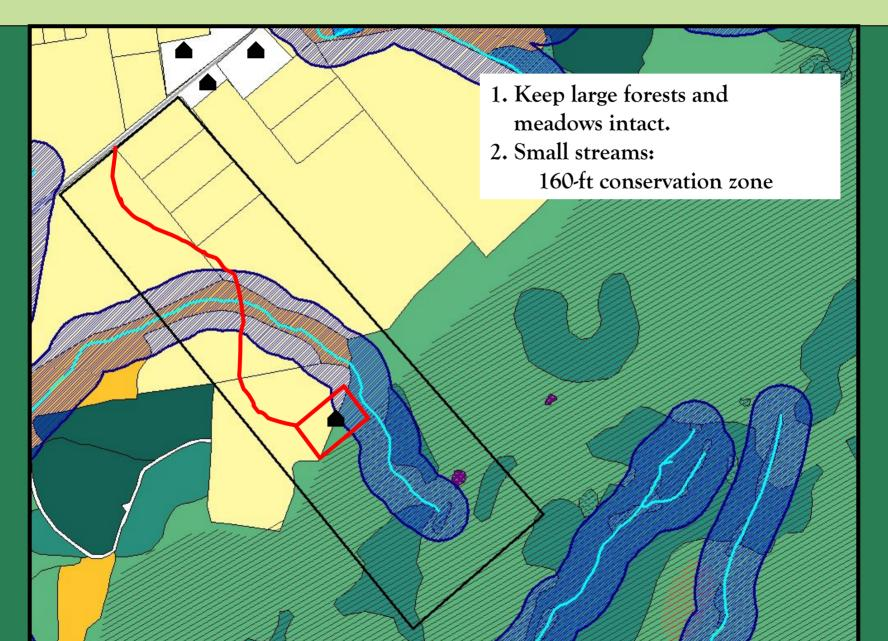
2. What are their conservation guidelines/zones?



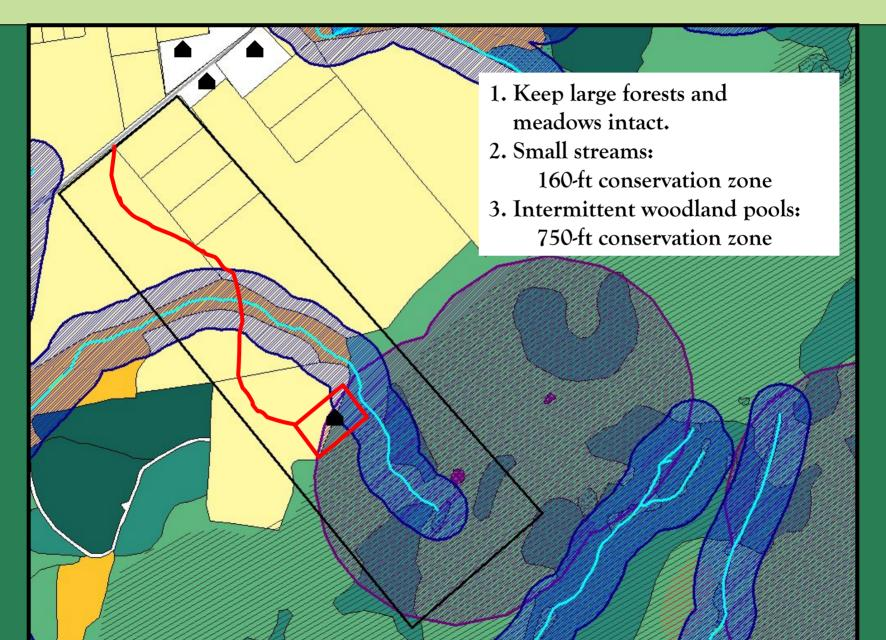
2. What are their conservation zones?



2. What are their conservation zones?



2. What are their conservation zones?



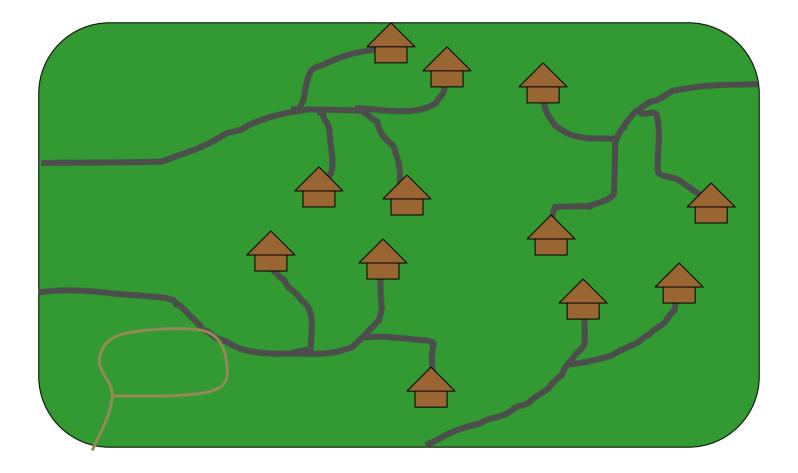
3. Can the proposal be modified?



3. Can the proposal be modified?



Cluster subdivision

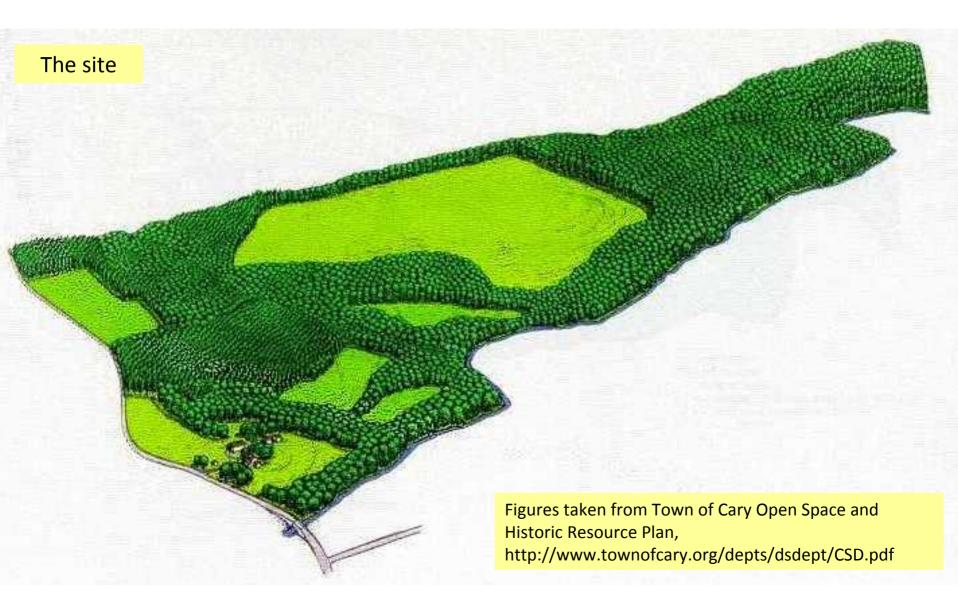


Site specific proposals

- I. Which priority habitats are on and near the site?
- 2. What are the conservation zones and/or conservation guidelines for each?
- 3. Can the proposal can be designed or modified to minimize impacts on these habitats?



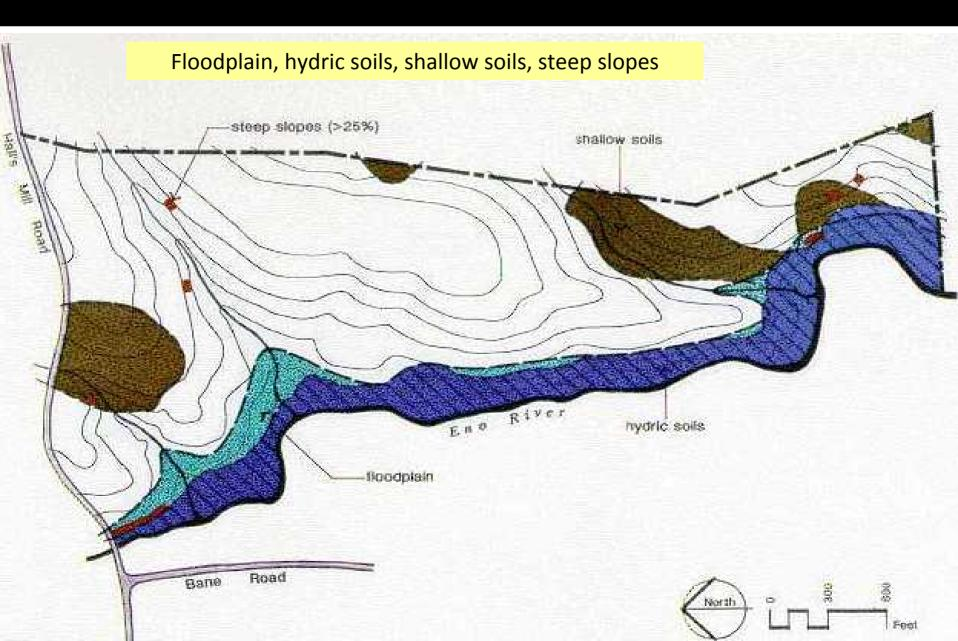
Subdivision- exercise



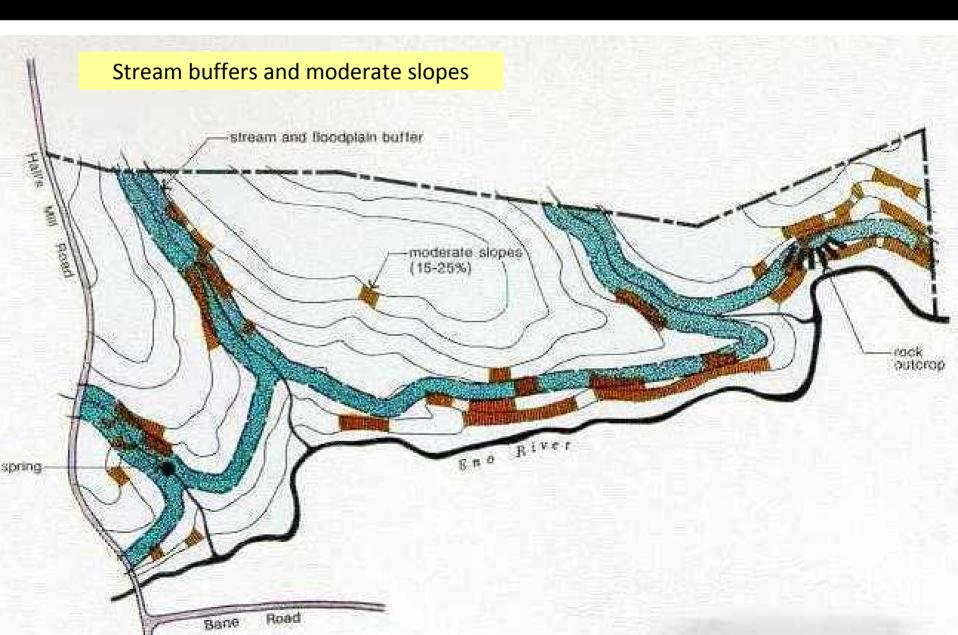
Vegetation and cultural resources



Natural constraints



Natural constraints



Vegetation and cultural resources



Conventional subdivision



Conservation subdivision?



Vegetation, wildlife, cultural resources





Hudsonia a non-profit institute

Nava Tabak Habitat Mapping Coordinator tabak@bard.edu P.O. Box 66, Red Hook, NY (845)758-0600 www.hudsonia.org

http://www.co.ulster.ny.us/planning/open.html

