ROUTE: NYS Route 32	2/212	LC	CATION	I: From SB	NYS Thr	uway Ex	it 20 to t	the At-Grade Rai	Iroad Crossi	ng
MUNICIPALITY: Town	n of Sauger	ties				COU	NTY: U	llster		
TIME PERIOD COVERE	D: 1/1/2	2012 - 12/3	1/2016	REFEREN	CE MAR	KERS/	NODES	32 8602 3121	- 32 860	2 3113
REMARKS: All Acciden	nts								DATE: 11	/1/2017
TIME OF DAY	# ACC	%	DIREC	CTION	# ACC		% [DIRECTION	# ACC	
6 AM - 10 AM	14	14.7%	North		34	18.0		Northeast	0	0.0%
10 AM - 4 PM	37	38.9%	South		22	11.6		Northwest	1	0.5%
4 PM - 7 PM	33	34.7%	East		83	43.9		Southeast	0	0.0%
7 PM - 12 AM	10	10.5%	West		45	23.8	٠,	Southwest	0	0.0%
12 AM - 6 AM	0	0.0%	-	. 1	400			Jnspecified	4	2.1%
Unspecified	1	1.1%	Tota	aı	189			mapeomea	7	2.170
Total	95		A C C II	DENT TYPE	- # ACC		0/ /	ACCIDENT TYPI	= # 400	
N/E A THED	# 400	0/	Rear E	DENT TYPE End	48	50.5		ACCIDENT TYPI Pedestrian	E # ACC 1	1.1%
WEATHER	# ACC	%	Overta		6	6.3		Bicycle	1	1.1%
Clear	62	65.3%	Right		17	17.9		Parked Vehicle	0	0.0%
Cloudy	24	25.3%	Left To	J		6.3		Backing		0.0%
Rain	4	4.2%	Right		6	6.3 3.2		•	0	
Snow	2	2.1%	J		3	3.2 3.2		Run Off The Road		0.0% 1.1%
Sleet/Hail/Freezing Rain	0	0.0%		Object	3			Animal	1	
Fog/Smog/Smoke	0	0.0%	Head		1	1.1		Other	8	8.4%
Unspecified	3	3.2%	Sides	wipe	0	0.0	% C	Jnspecified	0	0.0%
Total	95					Total		95		
SURFACE	# AC	c %	6		ACCIE	DENT SE	EVERIT	r # ACC	%	
Dry	78	82.1	1%		Fatal			0	0.0%	
Wet	11	11.6	6%		Injury			23	24.2%	
Mud/Slush	0	0.0)%		Prope	rty Dama	age	47	49.5%	
Snow/Ice	2	2.1			-	eportab	-	25	26.3%	
Unspecified	4	4.2				Total		95		
Total	95									
TIME OF YEAR	# AC	C %	6		TYPE	OF VEH	IICLE	# ACC	%	
Winter (Dec-Feb)	24	25.3			Passe	nger Ca	rs	184	97.4%	
Spring (Mar-May)	20	21.1				ercial V		5	2.6%	
Summer (Jun-Aug)	30	31.6				Total		189		
Fall (Sep-Nov)	21	22.1				TOTAL		109		
Total	95									
DAY OF WEEK	# AC	•	,		ПСП	COND	ITION	# ACC	%	
-		-	6				IIION			
Sunday	14	14.7			Daylig			76	80.0%	
Monday	9	9.5			Dawn/	Dusk		3	3.2%	
Tuesday	14	14.7			Night			14	14.7%	
Wednesday	6	6.3			Unspe	citied		2	2.1%	
Thursday	15	15.8				Total		95		
Friday	23	24.2								
Saturday	14	14.7	′%							
Total	95									
SUMMARY OF ACCIDE	NT SEVER	RITY BY YEA	AR:	2012	2013	2014	2015	2016		
Fatal Accidents				0	0	0	0	0		
Injury Accidents				4	7	6	3	3		
Property Damage Accide	ents			7	8	7	15	10		
Non-Reportable Acciden				2	4	5	8	6		
				13	19	18	26	19		
Total Accidents				13	13	10	20	19		

ROUTE: NYS Route 32			CATION	l: From Si	B NYS Thr			he At-Grade Raili	road Crossii	ng
MUNICIPALITY: Town			1/0040	DEFERE	IOE 1445		NTY: <u>U</u>		20.000	2442
TIME PERIOD COVERE		2012 - 12/3	1/2016	REFEREN	NCE MAR	KERS / I	NODES	32 8602 3121		
REMARKS: Rear End A	Accidents							^L	DATE: 11.	/1/2017
TIME OF DAY	# ACC	%	DIREC	CTION	# ACC	g	6 E	DIRECTION	# ACC	
6 AM - 10 AM	7	14.6%	North		6	5.99	% N	lortheast	0	0.0%
10 AM - 4 PM	20	41.7%	South		4	4.0	% N	lorthwest	0	0.0%
4 PM - 7 PM	16	33.3%	East		70	69.39	% 5	Southeast	0	0.0%
7 PM - 12 AM	4	8.3%	West		17	16.8°	% s	Southwest	0	0.0%
12 AM - 6 AM	0	0.0%	Tota	al	101		ι	Inspecified	4	4.0%
Unspecified	1	2.1%	100					·		
Total	48		۸۵۵۱۱	DENT TYP	E #ACC	o	% A	ACCIDENT TYPE	# ACC	
NA/E A TI IED	" 100	0/	Rear E		48	100.09		Pedestrian	# ACC	0.0%
WEATHER	# ACC	%	Overta		0	0.0		Bicycle	0	0.0%
Clear	31	64.6%	Right		0	0.0		Parked Vehicle	0	0.0%
Cloudy	13	27.1%	Left To	•	0	0.0		Backing	0	0.0%
Rain	2	4.2%	Right		0	0.0		Run Off The Road	_	0.0%
Snow	0	0.0% 0.0%		Object	0	0.0		nimal	0	0.0%
Sleet/Hail/Freezing Rain			Head	-	0	0.0		Other	0	0.0%
Fog/Smog/Smoke	0 2	0.0% 4.2%	Sides		0	0.0		Inspecified	0	0.0%
Unspecified		4.2%	0.000		· ·		, ,	•	· ·	0.070
Total	48			I		Total		48		
SURFACE	# ACC		%		ACCII	DENT SE	VERITY	# ACC	%	
Dry	41	85.4			Fatal			0	0.0%	
Wet	4		3%		Injury			12	25.0%	
Mud/Slush	0		0%		-	rty Dama	-	23	47.9%	
Snow/Ice	0		0%		Non-R	eportable	е	13	27.1%	
Unspecified	3	6.3	3%			Total		48		
Total	48									
TIME OF YEAR	# ACC	9	%		TYPE	OF VEH	ICLE	# ACC	%	
Winter (Dec-Feb)	12	25.0	0%		Passe	nger Car	S	99	98.0%	
Spring (Mar-May)	11	22.9	9%		Comm	nercial Ve	hicles	2	2.0%	
Summer (Jun-Aug)	15	31.3	3%			Total		101		
Fall (Sep-Nov)	10	20.8	3%							
Total	48									
DAY OF WEEK	# ACC)	%		LIGHT	CONDI	TION	# ACC	%	
Sunday	1		1%		Daylig			42	87.5%	
Monday	4		3%		Dawn			1	2.1%	
Tuesday	5	10.4			Night			4	8.3%	
Wednesday	3		3%		Unspe	cified		1	2.1%	
Thursday	8	16.7	7%		•	Total		48		
Friday	18	37.5	5%			· Jui		-10		
Saturday	9	18.8	3%							
Total	48									
SUMMARY OF ACCIDE	NT SEVER	ITY BY YE	AR:	2012	2013	2014	2015	2016		
Fatal Accidents				0	0	0	2013	0		
Injury Accidents				3	5	1	1	2		
Property Damage Accide	ente			5	4	3	4	7		
Non-Reportable Acciden				0	2	2	4	5		
•				8	- 11	6	9	14		
Total Accidents				0	1.1	v	9	14		

ROUTE: NYS Route 32 MUNICIPALITY: Town	2 / 212 n of Sauger		OCATION	: From SE	NYS Th		it 20 to t NTY: U	he At-Grade Raili Istor	road Crossii	ng
-			1/2016	DEFEDEN	CE MAD				22.060	2112
TIME PERIOD COVERE	-	2012 - 12/3	1/2016	KEFEKEN	CE WAR	NEKS/I	NODE2	32 8602 3121		
REMARKS: Overtaking	Accidents								DATE: 11,	/1/2017
TIME OF DAY	# ACC	%	DIREC	CTION	# ACC	, ,	% C	DIRECTION	# ACC	
6 AM - 10 AM	0	0.0%	North		4	33.39	% N	lortheast	0	0.0%
10 AM - 4 PM	2	33.3%	South		0	0.09	% N	lorthwest	0	0.0%
4 PM - 7 PM	3	50.0%	East		0	0.09	% 5	Southeast	0	0.0%
7 PM - 12 AM	1	16.7%	West		8	66.79	% 5	Southwest	0	0.0%
12 AM - 6 AM	0	0.0%	Tota	al	12		ι	Inspecified	0	0.0%
Unspecified	0	0.0%		4 1						
Total	6		ACCII	DENT TYPE	# ACC	. 0	% A	CCIDENT TYPE	# ACC	
	# 400	0/	Rear E		0	0.09		Pedestrian	0	0.0%
WEATHER	# ACC	%	Overta		6	100.09		Bicycle	0	0.0%
Clear	4	66.7%	Right		0	0.0		Parked Vehicle	0	0.0%
Cloudy	1	16.7% 0.0%	Left To	•	0	0.0		Backing	0	0.0%
Rain	0		Right		0	0.0		Run Off The Road	-	0.0%
Snow Sleet/Hail/Freezing Rain	1	16.7% 0.0%	_	Object	0	0.0		nimal	0	0.0%
Fog/Smog/Smoke	0	0.0%	Head	•	0	0.0		Other	0	0.0%
Unspecified	0	0.0%	Sides		0	0.0		Inspecified	0	0.0%
•		0.076		1 -				•		
Total	6					Total		6		
SURFACE	# AC	C 9	%		ACCI	DENT SE	VERITY	# ACC	%	
Dry	5	83.3			Fatal			0	0.0%	
Wet	0)%		Injury			0	0.0%	
Mud/Slush	0)%			rty Dama		3	50.0%	
Snow/Ice	1	16.7			Non-F	Reportable	е	3	50.0%	
Unspecified	0	0.0	0%			Total		6		
Total	6									
TIME OF YEAR	# AC	C 9	%		TYPE	OF VEH	ICLE	# ACC	%	
Winter (Dec-Feb)	2	33.3	3%		Passe	enger Car	s	12	100.0%	
Spring (Mar-May)	2	33.3	3%		Comn	nercial Ve	ehicles	0	0.0%	
Summer (Jun-Aug)	0	0.0)%			Total		12		
Fall (Sep-Nov)	2	33.3	3%							
Total	6									
DAY OF WEEK	# AC		%		LIGH'	T CONDI	TION	# ACC	%	
Sunday	2	33.3			Daylig			4	66.7%	
Monday	1	16.7			, ,	/Dusk		0	0.0%	
Tuesday	1	16.7			Night			2	33.3%	
Wednesday	1	16.7			-	ecified		0	0.0%	
Thursday	0	0.0	0%			Total		6		
Friday	0)%			· Jui		•		
Saturday	1	16.7	7%							
Total	6									
SUMMARY OF ACCIDE	NT SEVER	RITY BY YE	AR:	2012	2013	2014	2015	2016		
Fatal Accidents				0	0	0	2013	0		
Injury Accidents				0	0	0	0	0		
Property Damage Accide	ents			0	1	0	1	1		
Non-Reportable Acciden				1	0	1	1	0		
•				1	1	1	2	1		
Total Accidents				•	•	•	4	ı		

ROUTE: NYS Route 32 MUNICIPALITY: Town	2 / 212 n of Saugert		CATION	: From SE	NYS Thr		it 20 to t NTY: U	he At-Grade Raili Istor	road Crossii	ng
-			1/0010	DEFEREN	CE MADI	_	-		20.000	20442
TIME PERIOD COVERE	-	2012 - 12/3	1/2016	KEFEKEN	CE WAR	KEKS/I	NODE2	32 8602 3121		
REMARKS: Right Angle	e Accidents								DATE: 11	/1/2017
TIME OF DAY	# ACC	%	DIREC	CTION	# ACC	9	% [DIRECTION	# ACC	
6 AM - 10 AM	3	17.6%	North		12	35.39	% N	lortheast	0	0.0%
10 AM - 4 PM	9	52.9%	South		5	14.79	% N	lorthwest	0	0.0%
4 PM - 7 PM	4	23.5%	East		4	11.89	% 5	Southeast	0	0.0%
7 PM - 12 AM	1	5.9%	West		13	38.29	% 5	Southwest	0	0.0%
12 AM - 6 AM	0	0.0%	Tota	al	34		ι	Inspecified	0	0.0%
Unspecified	0	0.0%						·		
Total	17		ACCII	DENT TYPE	# ACC	o	% A	ACCIDENT TYPE	# ACC	
WEATHER	# ACC	%	Rear E		0	0.0		Pedestrian	0	0.0%
Clear	# ACC	% 64.7%	Overta		0	0.0		Bicycle	0	0.0%
Cloudy	5	29.4%	Right		17	100.09		Parked Vehicle	0	0.0%
Rain	0	0.0%	Left To	•	0	0.0		Backing	0	0.0%
Snow	1	0.0% 5.9%	Right		0	0.0		Run Off The Road	_	0.0%
Sleet/Hail/Freezing Rain	-	0.0%	•	Object	0	0.0		nimal	0	0.0%
Fog/Smog/Smoke	0	0.0%	Head	•	0	0.0		Other	0	0.0%
Unspecified	0	0.0%	Sides	vipe	0	0.09	% L	Inspecified	0	0.0%
Total	17	0.070				Total		17		
SURFACE	# ACC	. 9	/ ₆		ACCIE	DENT SE	VFRIT	′ # ACC	%	
Dry	14	82.4			Fatal			0	0.0%	
Wet	2	11.8			Injury			4	23.5%	
Mud/Slush	0	0.0				ty Dama	ae	10	58.8%	
Snow/Ice	1	5.9			-	eportable	-	3	17.6%	
Unspecified	0	0.0				Total		17		
Total	17					Total		17		
TIME OF YEAR	# ACC	9	%		TYPE	OF VEH	ICLE	# ACC	%	
Winter (Dec-Feb)	4	23.5	5%		Passe	nger Car	s	33	97.1%	
Spring (Mar-May)	2	11.8	3%		Comm	ercial Ve	hicles	1	2.9%	
Summer (Jun-Aug)	7	41.2	2%			Total		34		
Fall (Sep-Nov)	4	23.5	5%					•		
Total	17									
DAY OF WEEK	# ACC	9	%		LIGHT	CONDI	TION	# ACC	%	
Sunday	7	41.2	2%		Daylig	ht		15	88.2%	
Monday	0	0.0)%		Dawn/	Dusk		1	5.9%	
Tuesday	6	35.3	3%		Night			1	5.9%	
Wednesday	1	5.9	9%		Unspe	cified		0	0.0%	
Thursday	1	5.9	9%			Total		17		
Friday	1	5.9	9%							
Saturday	1	5.9	9%							
Total	17									
SUMMARY OF ACCIDE	NT SEVER	ITY BY YE	AR:	2012	2013	2014	2015	2016		
Fatal Accidents				0	0	0	0	0		
Injury Accidents				0	0	2	1	1		
Property Damage Accide	ents			1	3	1	4	1		
Non-Reportable Acciden				0	1	0	1	1		
Total Accidents				1	4	3	6	3		

ROUTE:	NYS Route 32	2/212	LC	CATION	l: From SB	NYS Thr	uway Ex	cit 20 to t	he At-Grade Rai	Iroad Cross	ing
MUNICIP	PALITY: Town	of Sauger	ties				COU	NTY: <i>U</i>	llster		
TIME PE	RIOD COVERE	D: 1/1/2	2012 - 12/3	1/2016	REFEREN	CE MAR	KERS/	NODES	32 8602 3121	- 32 860	2 3113
REMARK	(S: Night Accid	lents								DATE :1	1/1/2017
TIME OF	DAY	# ACC	%	DIREC	CTION	# ACC		% [DIRECTION	# ACC	
6 AM - 10		0	0.0%	North		7	26.9		Northeast	0	0.0%
10 AM - 4	4 PM	0	0.0%	South		5	19.2		Northwest	0	0.0%
4 PM - 7	7 PM	9	64.3%	East		8	30.8	% 5	Southeast	0	0.0%
7 PM - 12	2 AM	5	35.7%	West		6	23.1	•	Southwest	0	0.0%
12 AM - (6 AM	0	0.0%	-					Jnspecified	0	0.0%
Unspecifi	ed	0	0.0%	Tota	al	26			mspecified	U	0.070
Tota	al	14		A C C II	DENT TYPE	# ACC		% A	ACCIDENT TYPE	E # ACC	
\4/E 4 TI IE	- -	" 400	0/	Rear E		4 # ACC	28.6		edestrian	= # ACC 0	0.0%
WEATHE	:K	# ACC	%	Overta		2	14.3		Bicycle	0	0.0%
Clear		8	57.1%	Right		1	7.1		Parked Vehicle	0	0.0%
Cloudy		4	28.6%	Left To	Ū	3	21.4		Backing	0	0.0%
Rain		1	7.1%	Right		ე 1	21.4 7.1		Sacking Run Off The Roa		0.0%
Snow		1	7.1%	•		1	7.1 7.1		Animal		7.1%
	I/Freezing Rain	0	0.0%		Object	1				1	
Fog/Smog	-	0	0.0%	Head		0	0.0		Other	1	7.1%
Unspecifi	ed	0	0.0%	Sides	wipe	0	0.0	1% C	Jnspecified	0	0.0%
Tot	tal	14					Total		14		
SURFAC	E	# AC	9	6		ACCII	DENT SI	EVERITY	r # ACC	%	
Dry		10	71.4	1%		Fatal			0	0.0%	
Wet		3	21.4	1%		Injury			6	42.9%	
Mud/Slus	sh	0	0.0)%		Prope	rty Dama	age	2	14.3%	
Snow/Ice		1	7.1			-	eportab	-	6	42.9%	
Unspecific	ed	0	0.0)%			Total		14		
	Total	14									
TIME OF	YEAR	# AC	2 %	6		TYPE	OF VEH	IICLE	# ACC	%	
Winter	(Dec-Feb)	9	64.3	3%		Passe	nger Ca	rs	26	100.0%	
Spring	(Mar-May)	1	7.1	1%			nercial V		0	0.0%	
	(Jun-Aug)	2	14.3				Total		26		
Fall	(Sep-Nov)	2	14.3				IOlai		20		
	Total	14									
DAY OF	WFFK	# AC	. 9	/ ₆		LIGHT	COND	ITION	# ACC	%	
Sunday		2	14.3			Daylig			0	0.0%	
Monday		2	14.3			Daying			0	0.0%	
Tuesday		2	14.3			Night	Dusik		14	100.0%	
Wednesd	lov	1	7.1			Unspe	oified		0	0.0%	
Thursday	•	3	21.4			Orispe			-	0.076	
Friday		2	14.3				Total		14		
Saturday		2	14.3								
•	otal	14	17.0	70							
	otai	14									
SUMMAR	RY OF ACCIDE	NT SEVER	ITY BY YE	AR:	2012	2013	2014	2015	2016		
Fatal Acc	idents				0	0	0	0	0		
Injury Acc	cidents				0	4	1	0	1		
	Damage Accide	ents			1	0	1	0	0		
	ortable Accident				0	1	2	3	0		
	cidents				1	5	4	3	1		

ROUTE:	NYS Route 32	2/212	LC	CATION	l: From SB	NYS Thi	uway Ex	it 20 to t	he At-Grade Rai	Iroad Cross	ing
-	PALITY: Town						-	NTY: U			
TIME PE	RIOD COVERE	D: 1/1/2	2012 - 12/3	1/2016	REFEREN	CE MAR	KERS/	NODES	32 8602 3121	- 32 860	02 3113
REMARK	(S: Wet Paver	nent Accide	nts							DATE: 1	1/1/2017
TIME OF	DAY	# ACC	%	DIREC	CTION	# ACC	;	% [DIRECTION	# ACC	
6 AM - 1	0 AM	3	27.3%	North		4	18.2		Vortheast	0	0.0%
10 AM -	4 PM	2	18.2%	South		8	36.4		Vorthwest	0	0.0%
4 PM - 7	7 PM	5	45.5%	East		7	31.8	% 5	Southeast	0	0.0%
7 PM - 1	2 AM	1	9.1%	West		3	13.6	% 5	Southwest	0	0.0%
12 AM -	6 AM	0	0.0%	Tota	-I	22		ĺ	Inspecified	0	0.0%
Unspecifi	ied	0	0.0%	101	4 1						
Tota	al	11		ACCII	DENT TYPE	# ACC		% A	ACCIDENT TYPE	E # ACC	
\A/C A TI IC	-D	# 400	0/	Rear E		4	36.4		Pedestrian	0	0.0%
WEATHE	:K	# ACC	% 40.20/	Overta		0	0.0		Bicycle	0	0.0%
Clear		2	18.2%	Right A		2	18.2		Parked Vehicle	0	0.0%
Cloudy		5	45.5%	Left Tu	U	2	18.2		Backing	0	0.0%
Rain		4	36.4% 0.0%	Right		1	9.1		Run Off The Roa		0.0%
Snow	I/Crooning Dain	0		•	Object	0	0.0		Animal	0	0.0%
	I/Freezing Rain		0.0% 0.0%	Head	•	1	9.1		Other	1	9.1%
Fog/Smo Unspecifi	-	0	0.0%	Sidesv		0	0.0		Inspecified	0	0.0%
Tot		11	0.070		•		Total		11		
SURFAC	`F	# AC(• 0	 ⁄o		ACCII	DENT SE	=VERIT\	/ # ACC	%	
Dry	' _	0	0.0			Fatal	DENT OF	_ V _	0	0.0%	
Wet		11	100.0			Injury			4	36.4%	
Mud/Slus	sh	0	0.0				rty Dama	age	4	36.4%	
Snow/Ice		0	0.0			-	Reportabl	-	3	27.3%	
Unspecifi		0	0.0			110111	Total		11	21.070	
·	Total	11					Total		• • •		
TIME OF	YEAR	# ACC	5 %	6		TYPE	OF VEH	IICLE	# ACC	%	
Winter	(Dec-Feb)	3	27.3	3%		Passe	nger Ca	rs	21	95.5%	
Spring	(Mar-May)	1	9.1	%		Comn	nercial V	ehicles	1	4.5%	
Summer	(Jun-Aug)	5	45.5	5%			Total		22		
Fall	(Sep-Nov)	2	18.2	2%			· Otal				
	Total	11									
DAY OF	WEEK	# ACC	9	6		LIGH	CONDI	TION	# ACC	%	
Sunday		3	27.3	3%		Daylig	jht		7	63.6%	
Monday		2	18.2	2%		Dawn	/Dusk		1	9.1%	
Tuesday		1	9.1	%		Night			3	27.3%	
Wednesd	lay	2	18.2	2%		Unspe	ecified		0	0.0%	
Thursday	1	1	9.1	%			Total		11		
Friday		2	18.2								
Saturday		0	0.0)%							
То	otal	11									
SUMMAR	RY OF ACCIDE	NT SEVER	ITY BY YE	AR:	2012	2013	2014	2015	2016		
Fatal Acc	cidents				0	0	0	0	0		
Injury Aco					0	2	2	0	0		
	Damage Accide	ents			0	1	0	1	2		
	ortable Accident				0	0	2	0	1		
Total Ac	cidents				0	3	4	1	3		

ROUTE: NYS Route 32	2/212	LC	CATION	: From SB	NYS Thi	ruway Exi	t 20 to t	he At-Grade Rail	road Crossi	ing
	n of Saugert						TY: U			
TIME PERIOD COVERE			1/2016	REFERENC	CE MAR			32 8602 3121	- 32 860	2 3113
REMARKS: Intersection										1/1/2017
TIME OF DAY	# ACC	%	DIREC	CTION	# ACC	9/	6 D	IRECTION	# ACC	
6 AM - 10 AM	0	0.0%	North		2	12.5%	6 N	lortheast	0	0.0%
10 AM - 4 PM	2	25.0%	South		3	18.8%	6 N	lorthwest	0	0.0%
4 PM - 7 PM	4	50.0%	East		4	25.0%	6 S	outheast	0	0.0%
7 PM - 12 AM	2	25.0%	West		7	43.8%	6 S	Southwest	0	0.0%
12 AM - 6 AM	0	0.0%	Tota	al .	16		L	Inspecified	0	0.0%
Unspecified	0	0.0%	100							
Total	8		ACCII	DENT TYPE	# ACC	9/	. Δ	CCIDENT TYPE	# ACC	
WEATHER	# ACC	%	Rear E		5	62.5%		edestrian	0	0.0%
Clear	# ACC 2	25.0%	Overta		0	0.0%		sicycle	1	12.5%
	6	75.0%	Right	Anale	1	12.5%		arked Vehicle	0	0.0%
Cloudy Rain	0	0.0%	Left To	J	0	0.0%		acking	0	0.0%
Snow	0	0.0%	Right		1	12.5%		tun Off The Road	_	0.0%
Sleet/Hail/Freezing Rain	_	0.0%	•	Object	0	0.0%		nimal	0	0.0%
Fog/Smog/Smoke	0	0.0%	Head	•	0	0.0%		Other	0	0.0%
Unspecified	0	0.0%	Sides		0	0.0%		Inspecified	0	0.0%
Total	8	0.070		•		Total		8		
CUDEACE	# ACC	• 0	/ ₆		A C C II		VEDITV		%	
SURFACE	# ACC	ر 75.0			Fatal	DENT SE	VERIII	# ACC 0	96 0.0%	
Dry Wet	2	25.0			Injury			3	37.5%	
Mud/Slush	0	0.0				rty Dama	70	2	25.0%	
Snow/Ice	0	0.0			-	Reportable	_	3	37.5%	
Unspecified	0	0.0			INOII-I	-	•		37.370	
Total	8	0.0	,,,			Total		8		
TIME OF YEAR	# ACC	•	/ ₆		TYPF	OF VEHI	CLF	# ACC	%	
Winter (Dec-Feb)	3	37.5				enger Cars		15	93.8%	
Spring (Mar-May)	1	12.5				nercial Ve		1	6.3%	
Summer (Jun-Aug)	4	50.0				Total		16	0.070	
Fall (Sep-Nov)	0	0.0				TOtal		10		
Total	8									
DAY OF WEEK	# ACC	• 0	/ ₆		I ICH.	CONDIT	TION	# ACC	%	
Sunday	1	12.5			Daylig		1011	6	75.0%	
Monday	0	0.0			Dayng	•		0	0.0%	
Tuesday	1	12.5			Night	_ uon		2	25.0%	
Wednesday	1	12.5			Unspe	ecified		0	0.0%	
Thursday	2	25.0			Shope			-	0.070	
Friday	2	25.0				Total		8		
Saturday	1	12.5								
Total	8		.,,							
SUMMARY OF ACCIDE	NT SEVER	ITY BY YE	ΔR·	l						
	JEVEN				2013	2014	2015	2016		
Fatal Accidents				0	0	0	0	0		
Injury Accidents				0	2	1	0	0		
Property Damage Accide				1 0	0 1	0 2	1 0	0 0		
Non-Reportable Acciden	īS			-			-			
Total Accidents				1	3	3	1	0		

DOUTE: AUG D : 00	. /040		>	. <i>F</i> 00	A/\/O T'			h - 44 O	lunn and Oile and	
ROUTE: NYS Route 32			JCATION	:_	NYS Ih			he At-Grade Rail	road Crossir	ng
-	n of Saugert						NTY: <i>U</i>		22 222	
TIME PERIOD COVERE		012 - 12/3				KERS/I	NODES	32 8602 3121		
REMARKS: Intersection	n of NYS Ro	oute 212 Ra	mps to/fr	om Northbo	und I-87				DATE: 11	/1/2017
TIME OF DAY	# ACC	%	DIREC	CTION	# ACC	;	% [DIRECTION	# ACC	
6 AM - 10 AM	1	9.1%	North		4	19.0		Vortheast	0	0.0%
10 AM - 4 PM	4	36.4%	South		1	4.8		Vorthwest	0	0.0%
4 PM - 7 PM	3	27.3%	East		9	42.9		Southeast	0	0.0%
7 PM - 12 AM	2	18.2%	West		5	23.8	۰,	Southwest	0	0.0%
12 AM - 6 AM	0	0.0%	Tate	-1	24			Inspecified	2	9.5%
Unspecified	1	9.1%	Tota	31	21			, noposinou	_	0.070
Total	11									
				DENT TYPE				ACCIDENT TYPE		0.00/
WEATHER	# ACC	%	Rear E		7	63.6		Pedestrian	0	0.0%
Clear	8	72.7%	Overta		1	9.1		Bicycle	0	0.0%
Cloudy	2	18.2%	Right /	•	1 0	9.1		Parked Vehicle	0	0.0%
Rain	0	0.0%	Left Tu		0	0.0		Backing	0	0.0%
Snow	0	0.0%	Right T		0	0.0		Run Off The Road		0.0% 0.0%
Sleet/Hail/Freezing Rain	0	0.0%		Object	1	9.1		Animal	0	
Fog/Smog/Smoke	0	0.0%	Head		0 0	0.0		Other	1 0	9.1% 0.0%
Unspecified	1	9.1%	Sidesv	vipe	U	0.0	% C	Inspecified	U	0.0%
Total	11					Total		11		
SURFACE	# ACC	; 9	6		ACCI	DENT SE	EVERITY	/ # ACC	%	
Dry	10	90.9			Fatal			0	0.0%	
Wet	0	0.0)%		Injury			2	18.2%	
Mud/Slush	0	0.0)%		Prope	erty Dama	age	4	36.4%	
Snow/Ice	0	0.0)%		-	Reportabl	-	5	45.5%	
Unspecified	1	9.1	l %			Total		11		
Total	11									
TIME OF YEAR	# ACC	; 9	6		TYPE	OF VEH	IICLE	# ACC	%	
Winter (Dec-Feb)	3	27.3				enger Ca	-	20	95.2%	
Spring (Mar-May)	2	18.2				nercial Ve		1	4.8%	
Summer (Jun-Aug)	3	27.3				Total		21		
Fall (Sep-Nov)	3	27.3				TOtal		21		
Total	11									
DAY OF WEEK	# ACC	• 0	/ ₆		ПСП	T CONDI	TION	# ACC	0/	
		0.0			Daylig	T CONDI	HON		% 72.7%	
Sunday Monday	0	9.1			, ,	յու √Dusk		8	0.0%	
Tuesday	1 1	9.1 9.1			Night			0 2	18.2%	
Wednesday	1	9.1			-	ecified		1	9.1%	
Thursday	4	9. l 36.4			Onspi			•	J. I /0	
Friday	4	36.4				Total		11		
Saturday	0	0.0								
•	_	0.0	770							
Total	11									
SUMMARY OF ACCIDE	NT SEVER	TY BY YE	AR:	2012	2013	2014	2015	2016		
Fatal Accidents				0	0	0	0	0		
Injury Accidents				1	1	0	0	0		
Property Damage Accide	ents			1	0	1	2	0		
Non-Reportable Acciden				0	0	1	3	1		
Total Accidents				2	1	2	5	1		
TOTAL ACCIDENTS				-	•	_	J	•		

		_	CATION	: From SB	NYS Th	ruway Ex	it 20 to t	he At-Grade Rai	Iroad Cross	sing
LITY: Town	of Sauger	ties				COU	ΝΤΥ : <i>U</i>	llster		
OD COVERE	D: 1/1/2	2012 - 12/3	1/2016	REFEREN	CE MAF	KERS/	NODES	32 8602 3121	- 32 86	02 3113
Intersection	of NYS Ro	oute 212 an	d Kings H	lighway					DATE: 1	1/1/2017
ΔΥ	# ACC	%	DIREC	CTION	# ACC	2	% г	DIRECTION	# ACC	
				711011						0.0%
									-	0.0%
	1	16.7%	East		_				_	0.0%
λM	2	33.3%	West		5		~ .		-	0.0%
λM	0	0.0%			40					0.0%
	0	0.0%	lota	31	12			mopeomea	O	0.070
	6		ACCU	SENT TYPE	4 400		0/ /	ACCIDENT TYPI	- 4400	
										0.0%
					-					0.0%
					1			•		0.0%
	-		•	Ū	1					0.0%
	-				1			•		0.0%
. = .	=				0					0.0%
-				•						0.0%
Smoke	-									0.0%
	0	0.0%	Sidesv	vipe	U		/0 C	rispecified	U	0.0 /6
	6					Total		6		
	# ACC	9	%		ACCI	DENT SI	EVERITY	/ # ACC	%	
	5	83.3	3%		Fatal			0	0.0%	
	0	0.0	0%		Injury			0	0.0%	
	0	0.0	0%		Prope	erty Dama	age	5	83.3%	
	1	16.7	7%		Non-l	Reportab	le	1	16.7%	
	0	0.0	0%			Total		6		
otal	6									
EAR	# ACC	. 9	%		TYPE	OF VEH	IICLE	# ACC	%	
	2				Passe	enger Ca	rs	12		
•						•				
• •										
	-					TOTAL		12		
	6									
======================================	# ^ C (•			ПСП	T COND	ITION	# 400	0/	
EEN							IIION			
					,	-		-		
	0									
	1				•					
	-				Unsp			Ü	0.0%	
	-					Total		6		
	_									
		83.	3%							
	6									
OF ACCIDE	NT SEVER	ITY BY YE	AR:	2012	2013	2014	2015	2016		
ents				0	0	0	0	0		
				0	0	0	0	0		
mage Accide	nte			1	0	2	2	0		
IIIaye Accide										
able Accident				0	0	0	1	0		
	TOTACCIDE Cotal EAR Pec-Feb) Par-May) Per-Nov) Cotal EEK	DD COVERED: 1/1/2 Intersection of NYS Ro AY #ACC AM 1 PM 2 M 1 AM 2 AM 0 0 6 #ACC 5 0 0 1 reezing Rain 0 Smoke 0 0 6 #ACC 5 0 0 1 cotal 6 EAR #ACC 5 0 0 1 cotal 6 EAR #ACC 5 0 0 1 0 1 0 0 1 0 0 1 0 0 1 0 0 1 0 0 1 0 0 0 1 0 0 0 0 1 0	AY # ACC % AM 1 16.7% AM 2 33.3% AM 1 16.7% AM 2 33.3% AM 0 0.0% AM ACC % AM 0 0.0% AM	Try: Town of Saugerties 1/1/2012 - 12/31/2016	Town of Saugerties	Town of Saugerties	Try: Town of Saugerties	COUNTY: DOT COVERED: 1/1/2012 - 12/31/2016 REFERENCE MARKERS / NODES	COUNTY:	ITY: Town of Saugerties

ROUTE: NYS Route 32			CATION	l: From SB	NYS Th	ruway Ex	it 20 to t	he At-Grade Rai	Iroad Cross	sing
MUNICIPALITY: Town	n of Saugert	ies				COU	NTY: U	lster		
TIME PERIOD COVERE	D : 1/1/2	012 - 12/3	1/2016	REFEREN	CE MAR	KERS/	NODES	32 8602 3121	- 32 860	02 3113
REMARKS: Intersection	n of NYS Ro	ute 212 an	d Big Lots	s Driveway					DATE: 1	1/1/2017
TIME OF DAY	# ACC	%	DIREC	CTION	# ACC	;	% [DIRECTION	# ACC	
6 AM - 10 AM	0	0.0%	North		0	0.0		Northeast	0	0.0%
10 AM - 4 PM	3	75.0%	South		3	42.9		Vorthwest	0	0.0%
4 PM - 7 PM	1	25.0%	East		2	28.6		Southeast	0	0.0%
7 PM - 12 AM	0	0.0%	West		2	28.6	۰,	Southwest	0	0.0%
12 AM - 6 AM	0	0.0%	Tota	_1	7			Inspecified	0	0.0%
Unspecified	0	0.0%	100	4 1	7					0.070
Total	4		ACCII	DENT TYPE	: # ACC		% A	ACCIDENT TYPE	E # ACC	
N/C A TUED	# 400	0/	Rear E		2	, 50.0		Pedestrian	1	25.0%
WEATHER	# ACC	% 75.0%	Overta		1	25.0		Bicycle	0	0.0%
Clear	3	75.0%	Right		0	0.0		Parked Vehicle	0	0.0%
Cloudy	1	25.0% 0.0%	Left To	U	0	0.0		Backing	0	0.0%
Rain Snow	0	0.0%	Right		0	0.0		Run Off The Roa		0.0%
Sleet/Hail/Freezing Rain	-	0.0%	•	Object	0	0.0		Animal	0	0.0%
Fog/Smog/Smoke	0	0.0%	Head	•	0	0.0		Other	0	0.0%
Unspecified	0	0.0%	Sides		0	0.0		Jnspecified	0	0.0%
Total	4	0.070				Total		4		
	# 4 6 6	<u> </u>	,		400		-\/_DIT\		0/	
SURFACE	# ACC 4					DENT SI	EVERIII		%	
Dry Wet	0	100.0 0.0			Fatal Injury			0 2	0.0% 50.0%	
Mud/Slush	0	0.0			, ,	erty Dama	200	2	50.0%	
Snow/Ice	0	0.0			-	Reportable	-	0	0.0%	
Unspecified	0	0.0			INOI1-I	Total		-	0.070	
Total	4	0.0	.,,			TOTAL		4		
TIME OF YEAR	# ACC	. 0	%		TYPE	OF VEH	IICI F	# ACC	%	
Winter (Dec-Feb)	0	0.0				enger Ca		7	100.0%	
Spring (Mar-May)	2	50.0				nercial V		0	0.0%	
Summer (Jun-Aug)	1	25.0			Com		01110100		0.070	
Fall (Sep-Nov)	1	25.0				Total		7		
Total	4	_5.0	.,,							
DAY OF WEEK	# ACC	• 0	,		ПСП	T COND	ITION	# ACC	%	
-	# ACC	, 50.0	% no/:			T COND	IIION	# ACC 3	7 6 75.0%	
Sunday	0	0.0			Daylig	ynı /Dusk		0	0.0%	
Monday Tuesday	0	0.0			Night			1	25.0%	
Wednesday	0	0.0			•	ecified		0	0.0%	
Thursday	2	50.0			Onsp			-	0.0 /0	
Friday	0	0.0				Total		4		
Saturday	0	0.0								
Total	4	0.0	.,,							
SUMMARY OF ACCIDE		TV DV VE	ΛD.	<u> </u>						
	HI SEVERI	61 16/	٦١١.	2012	2013	2014	2015	2016		
Fatal Accidents				0	0	0	0	0		
Injury Accidents				1	1	0	0	0		
Property Damage Accide Non-Reportable Acciden				0 0	0 0	0 0	0 0	2 0		
Total Accidents	ເວ			1	1	0	0	2		
Total Accidents				•	•	U	U	_		

BALLER 10/0 =										
ROUTE: NYS Route 32			CATION	: From SB	NYS Thr			he At-Grade Raili	road Crossii	ng
-	n of Saugert						NTY: U			
TIME PERIOD COVERE		012 - 12/3			CE MAR	KERS/I	NODES	32 8602 3121		
REMARKS: Rear End A	Accidents ap	roaching R	ailroad C	rossing					DATE: 11	/1/2017
TIME OF DAY	# ACC	%	DIREC	CTION	# ACC	C	% [DIRECTION	# ACC	
6 AM - 10 AM	3	21.4%	North		0	0.0	% N	Northeast	0	0.0%
10 AM - 4 PM	7	50.0%	South		0	0.0	% N	Northwest	0	0.0%
4 PM - 7 PM	3	21.4%	East		31	100.0	% 5	Southeast	0	0.0%
7 PM - 12 AM	1	7.1%	West		0	0.0	% 5	Southwest	0	0.0%
12 AM - 6 AM	0	0.0%	T-4	_1	24			Jnspecified	0	0.0%
Unspecified	0	0.0%	Tota	31	31			, noposinou		0.070
Total	14		4001	>=\IT T\/DE				A COUDENIT TYPE	" 400	
			Rear E	DENT TYPE	# ACC 14			ACCIDENT TYPE		0.0%
WEATHER	# ACC	%	Overta			100.0		Pedestrian	0	0.0%
Clear	9	64.3%			0	0.0		Bicycle	0	
Cloudy	4	28.6%	Right A	•	0	0.0		Parked Vehicle	0	0.0%
Rain	1	7.1%	Left Tu		0	0.0		Backing	0	0.0%
Snow	0	0.0%	Right		0	0.0		Run Off The Road		0.0%
Sleet/Hail/Freezing Rain	0	0.0%		Object	0	0.0		Animal	0	0.0%
Fog/Smog/Smoke	0	0.0%	Head		0	0.0		Other	0	0.0%
Unspecified	0	0.0%	Sidesv	vipe	0	0.0	% L	Jnspecified	0	0.0%
Total	14					Total		14		
SURFACE	# ACC	9	%		ACCII	DENT SE	EVERIT	/ # ACC	%	
Dry	12	85.7			Fatal			0	0.0%	
Wet	1	7.1			Injury			2	14.3%	
Mud/Slush	0	0.0				rty Dama	ane	9	64.3%	
Snow/Ice	0	0.0			-	Reportabl	-	3	21.4%	
Unspecified	1	7.1			INOTIFI	-	C	_	21.470	
Total	14		,,,			Total		14		
TIME OF YEAR	# ACC	` 0	/ 6		TVDE	OF VEH	IICI E	# ACC	%	
		-				_	-			
Winter (Dec-Feb)	3	21.4				nger Ca		31	100.0%	
Spring (Mar-May)	4	28.6			Comm	nercial Ve	enicies	0	0.0%	
Summer (Jun-Aug)	4	28.6				Total		31		
Fall (Sep-Nov)	3	21.4	F%							
Total	14									
DAY OF WEEK	# ACC	9	6		LIGH	CONDI	TION	# ACC	%	
Sunday	0	0.0)%		Daylig	ht		14	100.0%	
Monday	2	14.3	3%		Dawn			0	0.0%	
Tuesday	2	14.3			Night			0	0.0%	
Wednesday	1	7.1			Unspe	ecified		0	0.0%	
Thursday	1	7.1			- 1	Total		14		
Friday	5	35.7				i Utai		14		
Saturday	3	21.4								
Total	14									
SUMMARY OF ACCIDE	INI SEVER	IIY BY YE	AK:	2012	2013	2014	2015	2016		
Fatal Accidents				0	0	0	0	0		
Injury Accidents				0	0	0	1	1		
Property Damage Accide	ents			2	3	0	2	2		
Non-Reportable Acciden				0	1	1	0	1		
Total Accidents				2	4	1	3	4		

PE	RIOD STUDI	ED:	#		[뉴	R			ROUTE NUMB	ET NAME: NYS Route 32 / 212 CASE No.			
FF	ROM: 1/1/20	012	V E	S E	G H	O A	s	w	LOCATION:	From SB	NYS Thruway Exit 20 to the At-Grade Railroad Crossing FILE:S	Saugen	ties
ТС	D: <u>12/31/2</u>	2016	H	V E	Т	D	U R	E A	MUNICIPALITY	: Town	of Saugerties COUNTY: Ulster BY:	JVR	
	60 MONT	'HS	Ċ	R	c o	C H	F	T	REFERENCE N	MARKER	S / NODES: 32 8602 3121 - 32 8602 3113 DATE:	11/1/20	017
No.	DATE	TIME	E S	T Y	N D	A R	CE	E R	CONTRIB. FACTORS	ACC. TYPE	ACCIDENT DESCRIPTION		KEY#
1	2/18/2012	15:00	2	PDO	1					Rend	V2 rear ended V1 stopped at railroad crossing e/o Abbotts Ct		18
2	3/29/2012	7:53	2	N/R	1	1	1	2	7 4	Ltrn	S1 made left turn collided with N2 on I-87 SB ramp at NY32		2
3	2/18/2012	13:40	2	PDO	1	1	1	1	9	Rend	E2 rear ended E1 slowing in traffic 30' w/o Railroad Ave		16
4	5/3/2012	14:47	1	INJ	1	1	1	1	4 14	Ped	S1 making RT C/W EB ped at Big Lots dwy 250' e/o Kings Hwy		15
5	5/23/2012	16:30	2	N/R	1	1	1	1	20 4	Ovtk	W1 changed lanes to bypass UV and c/w W2 30' e/o Kings Hwy		14
6	6/2/2012	12:20	2	INJ	1	1	1	2	4 9	Rend	E1 rear ended stopped E2 350' e/o Churchland Ln		7
7	6/8/2012	12:41	2	INJ	1	1	1	1	4 9	W1 rear ended W2 stopped in traffic at 1-87 northbound ramp		10	
8	6/15/2012	19:16	2	PDO	1	1	1	1	4	E1 RE stopped E2 in traffic due to train crossing @ Railroad Av		16	
9	6/15/2012	19:20	1	PDO	1	4	1	1	46	NW1 steering failed on ramp to NB NY 32, LC & C/W small trailer		3	
10	8/22/2012	17:30	2	PDO	1	2	1	2	4 9	Rend	W1 rear ended W2 while stopped in traffic on NY212 at NY32		4
11	10/12/2012	11:57	2	INJ	1	1	1	1	9	Rend	E2 starting in traffic RE stopped E1 100' w/o 1-87 NB ramp		7
12	10/27/2012	22:13	2	PDO	4	1	1	1	4 12	Rang	E1 ran red light and C/W N2 making LT at Kings Hwy & NY32/212		13
13	8/10/2012		2	PDO						Rend	V1 rear ended V2 on NY 32/212 at I-87 NB ramps		10
14	1/3/2013	17:59	2	INJ	5	1	1	2	9	Rend	E1 rear ended stopped E2 on NY 212 at NY 32		4
15	1/19/2013	16:09	2	N/R	1	1	1	1	4 9	Rend	E1 RE E2 while picking uo dropped item 50' w/o Abbotts Ct		16
16	1/25/2013	17:46	3	N/R	1	1	1	1	9	Rend	W3 rear ended W2 into W1 slowing in traffic on NY212 at NY32		4
17	2/15/2013	18:58	2	INJ	4	2	1	1	7 4	Ltrn	E1 making LT collided with W2 at Abbotts Ct		17
18	2/10/2013	16:04	2	N/R	1	1	1	2	26 7	Rang	W1 making LT collided with N2 at NY32 and I-87 southbound ramps		2
19	2/18/2013	18:40	1	N/R	4	1	1	1	26	FixO	S1 swerved to avoid veh, LC and hit sign at I-87 SB ramps		2
20	3/16/2013	14:14	2	PDO	1	1	1	1	4 60	Rend	E1 rear ended E2 slowing in traffic at Saugerties Manor Rd		7
21	4/19/2013	16:52	2	INJ	1	2	2	2	4	Rend	S1 rear ended S2 (truck)waiting to make RT onto NY212 from NY32		4
22	5/3/2013	17:30	3	PDO	1	1	1	1	9	Rend	E1 rear ended E2 into E3 both stopped 40' w/o Railroad Ave		16

PERIOD STUDIED:		ED:	#		ᅵᆸ	R			ROUTE NUME	BER/STRE	EET NAME: NYS Route 32 / 212 CASE No.		
FF	ROM: 1/1/20	012	V E	S E	G H	O A	s	w	LOCATION: From SB NYS Thruway Exit 20 to the At-Grade Railroad Crossing		NYS Thruway Exit 20 to the At-Grade Railroad Crossing FILE: Sa	FILE: Saugerties	
то): <u>12/31/2</u>	2016	H	V E	T	D	U R	E	MUNICIPALIT	MUNICIPALITY: Town of Saugerties COUNTY: Ulster		BY:JVR	
60_ MONTHS		HS	Ċ	R I	c o	С	F	T H	REFERENCE	MARKER	S / NODES: 32 8602 3121 - 32 8602 3113 DATE: 13	1/1/2017	
No.	DATE	TIME	E S	T Y	N D	A R	C E	E R	CONTRIB. FACTORS	ACC. TYPE	ACCIDENT DESCRIPTION	KEY#	
23	7/9/2013	8:05	2	PDO	1	1	1	2	7	Rang	W1 making LT C/W N2 (truck) at NY32 and I-87 southbound ramps	2	
24	7/20/2013	14:20	3	PDO	1	1	1	2	9	Rend	E1 rear ended E2 into E3 75' w/o Railroad Ave	16	
25	7/28/2013	18:08	2	PDO	1	1	2	2	4 69 60	Rang	W1 making LT collided with N2 at NY32 and I-87 southbound ramps	2	
26	8/12/2013	19:31	2	INJ	1	1	1	1	9	Rend	N2 stopped abruptly for veh & RE by N1 on NY32 at I-87 SB ramps	2	
27	9/29/2013	14:39	2	PDO	1	1	1	1	7	Rang	W1 making LT to park and ride C/W S2 at NY32 and I-87 SB ramps	2	
28	9/1/2013	13:22	2	PDO	1	1	1	2	7 18	Ovtk	W2 C/W W1 (police) with lights activated 240' e/o Kings Hwy	14	
29	11/14/2013	18:11	2	INJ	4	1	1	2	9 4	4 Rend E1 RE E2 slowing in traffic at Big Lots dwy 250' e/o Kings Hwy		15	
30	11/14/2013	8:56	2	PDO	1	1	1	2	9	9 Rend E1 rear ended slowing E2 60' e/o Railroad Ave		18	
31	12/26/2013	17:54	2	INJ	4	1	2	1	7 5	7 5 Ltrn S1 making LT C/W N2 at NY32 and I-87 southbound ramps		2	
32	12/19/2013	15:55	2	INJ	1	1	1	1	9 4	Rend	E1 RE E2 stopped in traffic on NY32/212 at I-87 NB ramps	10	
33	2/8/2014	14:10	2	PDO	1	1	1	1	4 9	Rend	W1 RE W2 waiting to make LT onto Kings Hwy from NY32/212	13	
34	3/24/2014	18:03	2	N/R	1	1	1	1	9	Rend	E1 rear ended E2 stopped for train at Railroad Ave	16	
35	4/18/2014	7:00	2	PDO	1	1	1	1	9	Rend	W1 rear ended W2 slowing in traffic 300' e/o Abbotts Ct	18	
36	4/28/2014	7:52	2	PDO	1	1	1	1	7 4	Othr	N1 (truck) making LT out of dwy C/W E2 415' e/o Railroad Ave	18	
37	6/4/2014	19:05	2	PDO	1	1	1	2	4	Rend	E2 rear ended E1 stopped in traffic at I-87 northbound ramps	10	
38	6/11/2014	15:15	2	INJ	1	1	2	2	7	Rang	S1 making LT C/W W2 at Saugerties Manor Rd and NY32/212	8	
39	6/14/2014	16:07	2	INJ	1	1	1	1	7 4	Ltrn	S1 making LT C/W N2 at NY32 and I-87 southbound ramps	2	
40	7/8/2014	12:52	2	PDO	1	1	1	1	7	Rang	W1 making LT collided with N2 at NY32 and I-87 southbound ramps	2	
41	7/7/2014	15:45	2	N/R	1	1	2	2	7 4 Othr S1 making LT out of dwy C/W W2 50' e/o Saugerties Manor Rd		9		
42	7/13/2014	21:16	2	N/R	4	1	2	2	7 Rtrn E1 making RT on red into dwy C/W S2 at NY32 and NY212		4		
43	5/31/2014	8:52	2	PDO	1	1	1	1	7 Rtrn N1 making RT on red and C/W E2 at NY32/212 and Kings Hwy		13		
44	7/8/2014	8:50	2	INJ	1	1	1	1	7 69	Rang E1 c/w N2 while a truck was parked on median at I-87 SB ramp		2 ISA Software 3.0	

PERIOD STUDIED:		ED:	#			R			ROUTE NUMB	ROUTE NUMBER/STREET NAME: NYS Route 32 / 212 CASE No				
FR	OM: 1/1/20	012	V E	S E	G H	O A	s	w	LOCATION: From SB NYS Thruway Exit 20 to the At-Grade Railroad Crossing		NYS Thruway Exit 20 to the At-Grade Railroad Crossing FILE: Sau	ugerties		
ТС	12/31/2	2016	H			of Saugerties COUNTY: Ulster BY:	BY:JVR							
60_ MONTHS		HS	Ċ	R	c o	С	F	T	REFERENCE I	MARKER	S / NODES: 32 8602 3121 - 32 8602 3113 DATE: 11/	/1/2017		
No.	DATE	TIME	E S	Y	N D	A R	CE	E R	CONTRIB. FACTORS	ACCIDENT DESCRIPTION		KEY#		
45	8/23/2014	11:39	2	N/R	1	1	1	2	9	Rend	W1 rear ended W2 stopped on NY212 at NY32	4		
46	7/31/2014	19:22	1	INJ	1	2	1	1	17 14	Bike	N1 c/w WB bicyclist running red light on NY32 at NY212	4		
47	10/6/2014	17:45	2	INJ	1	1	1	1	9 4	Rend	E1 rear ended E2 stopped in traffic at Saugerties Manor Rd	7		
48	12/7/2014	17:44	2	PDO	4	1	1	1	7	Othr	W1 making LT into Mobil dwy C/W E2 100' e/o Kings Hwy	14		
49	12/22/2014	17:37	2	N/R	4	1	1	1	7 4	Ovtk	N1 and N2 collided both making LT from I-87 NB ramp to NY32/212	10		
50	12/24/2014	17:35	2	INJ	4	1	2	3	20	Ltrn	S1 making LT C/W N2 at NY32 and I-87 southbound ramps	2		
51	1/29/2015	8:08	3	PDO	1	1	1	1	62	Rend E1 rear ended E2 into E3 both stopped at Saugerties Manor Rd		7		
52	2/17/2015	13:24	2	PDO	1	1	1	2	7	Rang N1 exiting dwy C/W E2 at NY212 and NY32		4		
53	2/24/2015	14:56	2	N/R	1	1	1	1	4 9	9 Rend E1 rear ended E2 at I-87 northbound ramps		10		
54	2/21/2015	21:44	2	N/R	5	1	4	4	28 9	Ovtk	N2 passed on left and C/W N1 on Kings Hwy at NY32/212	13		
55	3/3/2015	17:04	2	N/R	3	3	4	4	66	Rang	N1 slid through stop sign and C/W E2 at Railroad Ave	17		
56	3/13/2015	22:19	2	N/R	5	1	1	1	9	Rend	W2 rear ended W1 stopped at I-87 northbound ramps	10		
57	3/12/2015	8:31	2	PDO	1	1	1	1	4	Rend	E1 rear ended E2 stopped in traffic 40' w/o Saugerties Manor Rd	7		
58	4/21/2015	13:19	2	PDO	1	1	1	1	7	Rang	W2 failed to stop and C/W N1 at NY32 and I-87 southbound ramps	2		
59	4/25/2015	13:45	2	PDO	1	1	1	1	7 5	Ltrn	W1 making LT C/W E2 on NY32/212 at Kings Hwy	13		
60	4/28/2015	15:30	3	INJ	1	3	1	1	9	Rend	E1 rear ended E2 into E3 at Railroad Avenue	16		
61	6/9/2015	21:10	1	N/R	5	1	1	2	61	Anml	S1 (police) collided with WB deer on NY32 200' n/o NY212	3		
62	6/15/2015	7:28	2	PDO	1	1	2	3	9	Rend	E1 rear ended E2 stopped in traffic 40' w/o Railroad Ave	16		
63	6/14/2015	13:29	2	PDO	1	1	1	1	7 Rang W2 making LT collided with N1 at NY32 and I-87 southbound ramps		2			
64	7/24/2015	17:49	2	N/R	1	1	1	1	4 19 Rend E1 rear ended E2 stopped in traffic 30' w/o Churchland Ln		5			
65	7/13/2015	16:40	2	PDO	1	1	1	1	4 18 Othr W1 (with trailer) made LT into dwy & C/W N2 100' e/o Kings Hwy		14			
66	7/31/2015	17:25	2	N/R	1	1	1	1	4	Rend E1 rear ended E2 starting in traffic 250' e/o Churchland Ln		7		
	9 4.94		A Software 3.0											

FACTORS 1776	PERIOD STUDIED:				L	R			ROUTE NUMBER/STREET NAME: NYS Route 32 / 212 CASE No				
To: 12/31/2016 H V R F R V R F R V R F R V R F R V R F R R R R R R R R	FR	ROM: 1/1/20	012		S			s	w	LOCATION:	NYS Thruway Exit 20 to the At-Grade Railroad Crossing FILE: Sau	gerties	
No. DATE TIME T	ТС	TO: 12/31/2016 H V T [U	E	MUNICIPALITY	MUNICIPALITY: Town of Saugerties COUNTY: Ulster BY: JVF					
No. DATE TIME S T N A C E T THE T N A C E T THE THE		60_ MONTHS			R			F	Т	REFERENCE I	MARKER	S / NODES: 32 8602 3121 - 32 8602 3113 DATE: 11/	1/2017
68 9/3/2015 17:00 2 PDO 1 1 1 2 69 Othr N2 (tow truck) making RT C/W N1 stopped in RSh on I-87 NB ramps	No.	DATE	TIME	E		N	Α	C	E			ACCIDENT DESCRIPTION	KEY#
69 9/11/2015 18:57 1 N/R 1 2 1 1 4 69 FixO E1 on RSh, backed into tree merging onto road w/o I-87 NB ramps 70 9/24/2015 7:32 2 PDO 1 1 1 1 1 1 7 Rang W1 ran red light and C/W S2 at NY32/212 and I-87 NB ramps 71 9/27/2015 14:29 2 INJ 1 1 1 1 1 7 Rtm E1 making RT C/W N2 at NY32 and I-87 southbound ramps 72 9/1/2015 17:55 2 PDO 1 1 1 1 1 1 3 7 Ovtk W1 changing lanes collided with W2 at Kings Hwy 73 11/13/2015 13:58 2 PDO 1 2 1 2 9 4 Rend E1 rear ended E2 stopped in traffic 90' w/o Railroad Ave 74 12/18/2015 12:43 2 INJ 1 1 1 1 1 7 7 17 Rang W2 making LT collided with N1 at NY32 and I-87 southbound ramps 75 12/8/2015 18:00 2 PDO 1 1 1 1 1 1 9 13 Rend W1 rear ended W2 stopped to make LT at Churchland Ln 76 11/5/2016 18:05 2 INJ 4 2 1 1 9 13 Rend W1 rear ended W2 stopped for train 50' w/o Railroad Ave 78 2/21/2016 14:00 2 N/R 1 1 1 1 1 1 9 Rend E1 rear ended E2 stopped in traffic at I-87 NB ramps 80 5/8/2016 13:47 2 PDO 1 1 1 1 1 1 20 Ovtk W1 changing lanes C/W W2 at Big Lots dwy 250' e/o Kings Hwy 81 6/3/2016 13:14 2 PDO 1 1 1 1 1 0 9 Rend E1 rear ended E2 stopped for train 100' w/o Railroad Ave 82 5/17/2016 15:16 2 PDO 1 1 1 1 1 0 9 Rend E1 rear ended E2 stopped in traffic at I-87 NB ramps 80 5/8/2016 13:14 2 PDO 1 1 1 1 1 0 9 Rend E1 rear ended E2 stopped in traffic at I-87 NB ramps 81 6/3/2016 13:14 2 PDO 1 1 1 1 1 0 9 Rend E1 rear ended E2 stopped for train 100' w/o Railroad Ave 82 5/17/2016 15:16 2 PDO 1 1 1 1 1 0 9 Rend E1 rear ended E2 stopped for train 100' w/o Railroad Ave 83 7/10/2016 13:14 2 PDO 1 1 1 1 1 0 9 Rend E1 rear ended E2 stopped for train 100' w/o Railroad Ave 84 8/7/2016 13:26 2 PDO 1 1 1 1 1 1 1 9 Rend E1 rear ended E2 stopped for train 100' w/o Railroad Ave 85 8/13/2016 12:04 2 N/R 1 1 1 1 1 1 9 Rend E1 rear ended E2 stopped in traffic 30' e/o Churchland Ln 86 9/16/2016 17:00 2 PDO 1 2 1 2 3 8 Rend E1 rear ended E2 stopped in traffic 30' e/o Churchland Ln 87 9/18/2016 17:06 2 PDO 2 1 2 1 2 3 8 Rend E1 rear ended E2 stopped in traffic 30' e/o Churchland Ln	67	7/16/2015	11:30	2	PDO	1	1	1	1	7	Othr	S2 making LT from dwy C/W W1 100' w/o Tomsons Rd	11
70 9/24/2015 7:32 2 PDO 1 1 1 1 17 Rang W1 ran red light and C/W S2 at NY32/212 and I-87 NB ramps 71 9/27/2015 14:29 2 INJ 1 1 1 1 7 Rtm E1 making RT C/W N2 at NY32 and I-87 southbound ramps 72 9/11/2015 13:58 2 PDO 1 2 1 2 9 4 Rend E1 rear ended E2 stopped in traffic 90' w/o Railroad Ave 74 12/18/2015 12:43 2 INJ 1 1 1 1 7 7 17 Rang W2 making LT collided with N1 at NY32 and I-87 southbound ramps 75 12/8/2015 18:00 2 PDO 1 1 1 1 9 13 Rend W1 rear ended W2 stopped to make LT at Churchland Ln 77 2/5/2016 18:05 2 INJ 4 2 1 1 9 13 Rend E1 rear ended E2 stopped for train 50' w/o Railroad Ave 78 2/21/2016 14:00 2 N/R 1 1 1 1 1 9 Rend E1 rear ended E2 stopped for train 50' w/o Railroad Ave 79 4/21/2016 14:00 2 N/R 1 1 1 1 1 1 1 1 1	68	9/3/2015	17:00	2	PDO	1	1	1	2	69	Othr	N2 (tow truck) making RT C/W N1 stopped in RSh on I-87 NB ramps	10
71 9/27/2015 14:29 2 INJ 1 1 1 7 Rtrn E1 making RT C/W N2 at NY32 and I-87 southbound ramps 72 9/1/2015 17:55 2 PDO 1 7 17 Rand E1 rear ended E2 stopped in traffic 90' w/o Railroad Ave 74 12/8/2015 18:00 2 PDO 1 1 1 1 7 17 Rang W2 making LT collided with N1 at NY32 and I-87 southbound ramps 75 12/8/2015 18:00 2 PDO 1 1 1 1 1 7 17 Rang W2 making LT collided with N1 at NY32 and I-87 southbound ramps 75 12/8/2016 18:05 2 INJ 1	69	9/11/2015	18:57	1	N/R	1	2	1	1	4 69	FixO	E1 on RSh, backed into tree merging onto road w/o I-87 NB ramps	10
72 9/1/2015 17:55 2 PDO 1 7 17 Rang W2 making LT collided with N1 at NY32 and I-87 southbound ramps 1 <td>70</td> <td>9/24/2015</td> <td>7:32</td> <td>2</td> <td>PDO</td> <td>1</td> <td>1</td> <td>1</td> <td>1</td> <td>17</td> <td>Rang</td> <td>W1 ran red light and C/W S2 at NY32/212 and I-87 NB ramps</td> <td>10</td>	70	9/24/2015	7:32	2	PDO	1	1	1	1	17	Rang	W1 ran red light and C/W S2 at NY32/212 and I-87 NB ramps	10
73 11/13/2015 13:58 2 PDO 1 2 1 2 9 4 Rend E1 rear ended E2 stopped in traffic 90' w/o Railroad Ave 74 12/18/2015 12:43 2 INJ 1	71	9/27/2015	14:29	2	INJ	1	1	1	1	7	Rtrn	E1 making RT C/W N2 at NY32 and I-87 southbound ramps	2
74 12/18/2015 12:43 2 INJ 1 1 1 1 1 7 17 Rang W2 making LT collided with N1 at NY32 and I-87 southbound ramps 75 12/8/2015 18:00 2 PDO 1 1 9 13 Rend W1 rear ended W2 stopped to make LT at Churchland Ln 76 1/5/2016 18:05 2 INJ 4 2 1 1 9 13 Rend W1 rear ended W2 stopped to make LT at Churchland Ln 77 2/5/2016 12:52 2 N/R 1 1 1 9 Rend E1 rear ended E2 stopped for train 50' w/o Railroad Ave 78 2/21/2016 14:00 2 N/R 1 1 1 9 Rend E1 rear ended E2 stopped for train 50' w/o Railroad Ave 80 5/8/2016 13:47 2 PDO 1 1 1 1 9 Rend E1 rear ended E2 stowing in traffic at I-87 NB ramps 81 6/3/2016 11:13 2 INJ	72	9/1/2015	17:55	2	PDO	1	1	1	1	13 7	Ovtk	W1 changing lanes collided with W2 at Kings Hwy	13
75	73	11/13/2015	13:58	2	PDO	1	2	1	2	9 4	Rend E1 rear ended E2 stopped in traffic 90' w/o Railroad Ave		16
76 1/5/2016 18:05 2 INJ 4 2 1 1 9 13 Rend W1 rear ended W2 stopped to make LT at Churchland Ln 77 2/5/2016 12:52 2 N/R 1 1 1 9 Rend E1 rear ended E2 stopped for train 50' w/o Railroad Ave 78 2/21/2016 14:00 2 N/R 1 2 PDO 1 1 1 1 2 0 Vtk W1 changing lanes C/W W2 at Big Lots dwy 250' e/o Kings Hwy 81	74	12/18/2015	12:43	2	INJ	1	1	1	1	7 17	7 17 Rang W2 making LT collided with N1 at NY32 and I-87 southbound ramps		2
77 2/5/2016 12:52 2 N/R 1 1 1 9 Rend E1 rear ended E2 stopped for train 50' w/o Railroad Ave 78 2/21/2016 14:00 2 N/R 1 <td< td=""><td>75</td><td>12/8/2015</td><td>18:00</td><td>2</td><td>PDO</td><td></td><td>1</td><td></td><td></td><td></td><td colspan="2">Othr S2 making RT out of dwy C/W E1 making LT to Saugerties Manor Rd</td><td>8</td></td<>	75	12/8/2015	18:00	2	PDO		1				Othr S2 making RT out of dwy C/W E1 making LT to Saugerties Manor Rd		8
78 2/21/2016 14:00 2 N/R 1	76	1/5/2016	18:05	2	INJ	4	2	1	1	9 13	Rend	W1 rear ended W2 stopped to make LT at Churchland Ln	6
79 4/21/2016 14:00	77	2/5/2016	12:52	2	N/R	1	1	1	1	9	Rend	E1 rear ended E2 stopped for train 50' w/o Railroad Ave	16
80	78	2/21/2016	14:00	2	N/R	1	1	1	1	69	Rang	W2 making LT collided with S1 at NY32 and I-87 SB ramps	2
81 6/3/2016 11:13 2 INJ 1 2 1 2 4 24 Rend E1 rear ended E2 slowing in traffic 215' e/o Railroad Ave 82 5/17/2016 15:16 2 PDO 1 1 0 0 1 9 4 Rend E1 rear ended E2 stopped for train 100' w/o Railroad Ave 83 7/10/2016 13:14 2 PDO 1 1 1 1 0 9 Rend S2 RE S1 stopped in traffic at Big Lots dwy 250' e/o Kings Hwy 84 8/7/2016 13:26 2 PDO 1 1 1 1 7 4 Rang S1 making LT from dwy C/W W2 100' w/o Tomsons Rd 85 8/13/2016 12:04 2 N/R 1 1 1 1 9 Rend E1 rear ended E2 slowing in traffic 75' w/o Churchland Ln 86 9/16/2016 17:00 2 PDO 1 2 1 1 4 9 Rend E1 rear ended E2 stopped in traffic 30' e/o Churchland Ln 87 9/18/2016 7:46 2 PDO 2 1 2 3 8 HdOn S2 fell asleep and C/W N1 100' n/o Augusta Savage Rd	79	4/21/2016	14:00	2	N/R	1	1	1	1	19	Rend	E1 rear ended E2 stopped in traffic at I-87 NB ramps	10
82 5/17/2016 15:16 2 PDO 1 1 0 1 9 4 Rend E1 rear ended E2 stopped for train 100' w/o Railroad Ave 83 7/10/2016 13:14 2 PDO 1 1 1 1 1 9 Rend S2 RE S1 stopped in traffic at Big Lots dwy 250' e/o Kings Hwy 84 8/7/2016 13:26 2 PDO 1 1 1 1 1 7 4 Rang S1 making LT from dwy C/W W2 100' w/o Tomsons Rd 85 8/13/2016 12:04 2 N/R 1 1 1 1 9 Rend E1 rear ended E2 slowing in traffic 75' w/o Churchland Ln 86 9/16/2016 17:00 2 PDO 1 2 1 1 4 9 Rend E1 rear ended E2 stopped in traffic 30' e/o Churchland Ln 87 9/18/2016 7:46 2 PDO 2 1 2 3 8 HdOn S2 fell asleep and C/W N1 100' n/o Augusta Savage Rd	80	5/8/2016	13:47	2	PDO	1	1	1	1	20	Ovtk	W1 changing lanes C/W W2 at Big Lots dwy 250' e/o Kings Hwy	15
83 7/10/2016 13:14 2 PDO 1 1 1 1 1 9 Rend S2 RE S1 stopped in traffic at Big Lots dwy 250' e/o Kings Hwy 84 8/7/2016 13:26 2 PDO 1 1 1 1 7 4 Rang S1 making LT from dwy C/W W2 100' w/o Tomsons Rd 85 8/13/2016 12:04 2 N/R 1 1 1 1 9 Rend E1 rear ended E2 slowing in traffic 75' w/o Churchland Ln 86 9/16/2016 17:00 2 PDO 1 2 1 1 4 9 Rend E1 rear ended E2 stopped in traffic 30' e/o Churchland Ln 87 9/18/2016 7:46 2 PDO 2 1 2 3 8 HdOn S2 fell asleep and C/W N1 100' n/o Augusta Savage Rd	81	6/3/2016	11:13	2	INJ	1	2	1	2	4 24	Rend	E1 rear ended E2 slowing in traffic 215' e/o Railroad Ave	18
84 8/7/2016 13:26 2 PDO 1 1 1 1 7 4 Rang S1 making LT from dwy C/W W2 100' w/o Tomsons Rd 85 8/13/2016 12:04 2 N/R 1 1 1 1 9 Rend E1 rear ended E2 slowing in traffic 75' w/o Churchland Ln 86 9/16/2016 17:00 2 PDO 1 2 1 1 4 9 Rend E1 rear ended E2 stopped in traffic 30' e/o Churchland Ln 87 9/18/2016 7:46 2 PDO 2 1 2 3 8 HdOn S2 fell asleep and C/W N1 100' n/o Augusta Savage Rd	82	5/17/2016	15:16	2	PDO	1	1	0	1	9 4	Rend	E1 rear ended E2 stopped for train 100' w/o Railroad Ave	16
85 8/13/2016 12:04 2 N/R 1 1 1 1 9 Rend E1 rear ended E2 slowing in traffic 75' w/o Churchland Ln 86 9/16/2016 17:00 2 PDO 1 2 1 1 4 9 Rend E1 rear ended E2 stopped in traffic 30' e/o Churchland Ln 87 9/18/2016 7:46 2 PDO 2 1 2 3 8 HdOn S2 fell asleep and C/W N1 100' n/o Augusta Savage Rd	83	7/10/2016	13:14	2	PDO	1	1	1	1	9	Rend	S2 RE S1 stopped in traffic at Big Lots dwy 250' e/o Kings Hwy	15
86 9/16/2016 17:00 2 PDO 1 2 1 1 4 9 Rend E1 rear ended E2 stopped in traffic 30' e/o Churchland Ln 87 9/18/2016 7:46 2 PDO 2 1 2 3 8 HdOn S2 fell asleep and C/W N1 100' n/o Augusta Savage Rd	84	8/7/2016	13:26	2	PDO	1	1	1	1	7 4	7 4 Rang S1 making LT from dwy C/W W2 100' w/o Tomsons Rd		11
87 9/18/2016 7:46 2 PDO 2 1 2 3 8 HdOn S2 fell asleep and C/W N1 100' n/o Augusta Savage Rd	85	8/13/2016	12:04	2	N/R	1	1	1	1	9 Rend E1 rear ended E2 slowing in traffic 75' w/o Churchland Ln		5	
	86	9/16/2016	17:00	2	PDO	1	2	1	1	4 9 Rend E1 rear ended E2 stopped in traffic 30' e/o Churchland Ln		E1 rear ended E2 stopped in traffic 30' e/o Churchland Ln	7
	87	9/18/2016	7:46	2	PDO	2	1	2	3	8 HdOn S2 fell asleep and C/W N1 100' n/o Augusta Savage Rd		1	
88 9/30/2016 16:48 2 PDO 1 1 2 3 66 Rend E2 rear ended E1 stopped in traffic 300' w/o I-87 NB ramps	88	9/30/2016	16:48	2	PDO	1	1	2	3	66	66 Rend E2 rear ended E1 stopped in traffic 300' w/o I-87 NB ramps		7

PE	RIOD STUDI	ED:	#		ᅡ	R			ROUTE NUMB	ROUTE NUMBER/STREET NAME: NYS Route 32 / 212		
FROM: 1/1/2012		012	V E	S	G	O	s	w	LOCATION:	From SB	NYS Thruway Exit 20 to the At-Grade Railroad Crossing FILE: Saug	erties
TO: <u>12/31/2016</u>		2016	H	V	T	D	U R	E A	MUNICIPALITY	MUNICIPALITY: Town of Saugerties COUNTY: Ulster		/R
	60 MONT			S / NODES: 32 8602 3121 - 32 8602 3113 DATE: 11/1/	2017							
No.	DATE	TIME	S S	Y	N D	A R	C E	E R	CONTRIB. FACTORS	ACC. TYPE	ACCIDENT DESCRIPTION	KEY#
89	10/16/2016	16:29	2	INJ	1	1	1	1	17	Rang	W1 making LT collided with N2 at NY32 and I-87 southbound ramps	2
90	9/30/2016	15:04	2	N/R	1	1	1	2	13 9	Rend	N2 rear ended N1 on NY32 at I-87 southbound ramps	2
91	9/11/2015	12:26	2	PDO	1	1	1	1	7	Othr	S1 making RT from dwy C/W W2 10' e/o Saugerties Manor Rd	9
92	10/26/2016	9:06	2	PDO	1	1	1	1	9 4	Rend	E1 rear ended E2 stopped for train 25' w/o Railroad Ave	16
93	11/10/2016	16:54	2	PDO	3	1	1	2	9	Rend	E1 rear ended E2 stopped in traffic 100' e/o Churchland Ln	
94	12/27/2016	9:49	2	N/R	1	1	2	1	4	Rend	E1 rear ended E2 stopped in traffic 100' e/o I-87 NB ramps	
95	3/4/2016	17:23	2	PDO	1	1	1	1	26	Rend	N1 stopped abruptly for vehicle and RE by N2 at I-87 NB ramps	

ABBREVIATIONS:

CO - Cut Off INJ - Injury Skdg - Skidding DWI - Driving While Intoxicated dwy - Driveway FAT - Fatal Injury Bike - Bicycle LC - Lost Control RM or Key # - Reference Marker LT - Left Turn PDO - Property Damage Only Park - Parked Vehicle ChLn - Changed Lanes RT - Right Turn N# - Northbound Vehicle # N/R - Non-Reportable Anml - Animal STA - Swerved To Avoid S# - Southbound Vehicle # R/L - Right Lane Back - Backing GR - Guide Rail Rend - Rear End E# - Eastbound Vehicle # L/L - Left Lane Ovtk - Overtake Ped - Pedestrian W# - Westbound Vehicle # C/L - Center Lane JB - Jersey Barrier Rtrn - Right Turn Othr - Other CB - Concrete Barrier NB - Northbound R/C/L - Right Center Lane ROR - Run Off Roadway V - Vehicle SB - Southbound L/C/L - Left Center Lane IA - Impact Attenuator Ltrn - Left Turn CV - Construction Vehicle SB - Sand Barrel EB - Eastbound RS - Right Side Rang - Right Angle EV - Emergency Vehicle UP - Utility Pole WB - Westbound RSh - Right Shoulder Side - Sideswipe UV - Uninvolved Vehicle LP - Light Pole n/o - North of LS - Left Side GT - General Traffic s/o - South of LSh - Left Shoulder HdOn - Head On ROW - Right of Way Ovrt - Overturned HT - Heavy Traffic LSA - Left Scene of Accident e/o - East of CM - Center Median FixO - Fixed Object MC - Motorcycle RTOR - Right Turn on Red w/o - West of c/w - Collided with

APPARENT CONTRIBUTING FACTORS: HUMAN

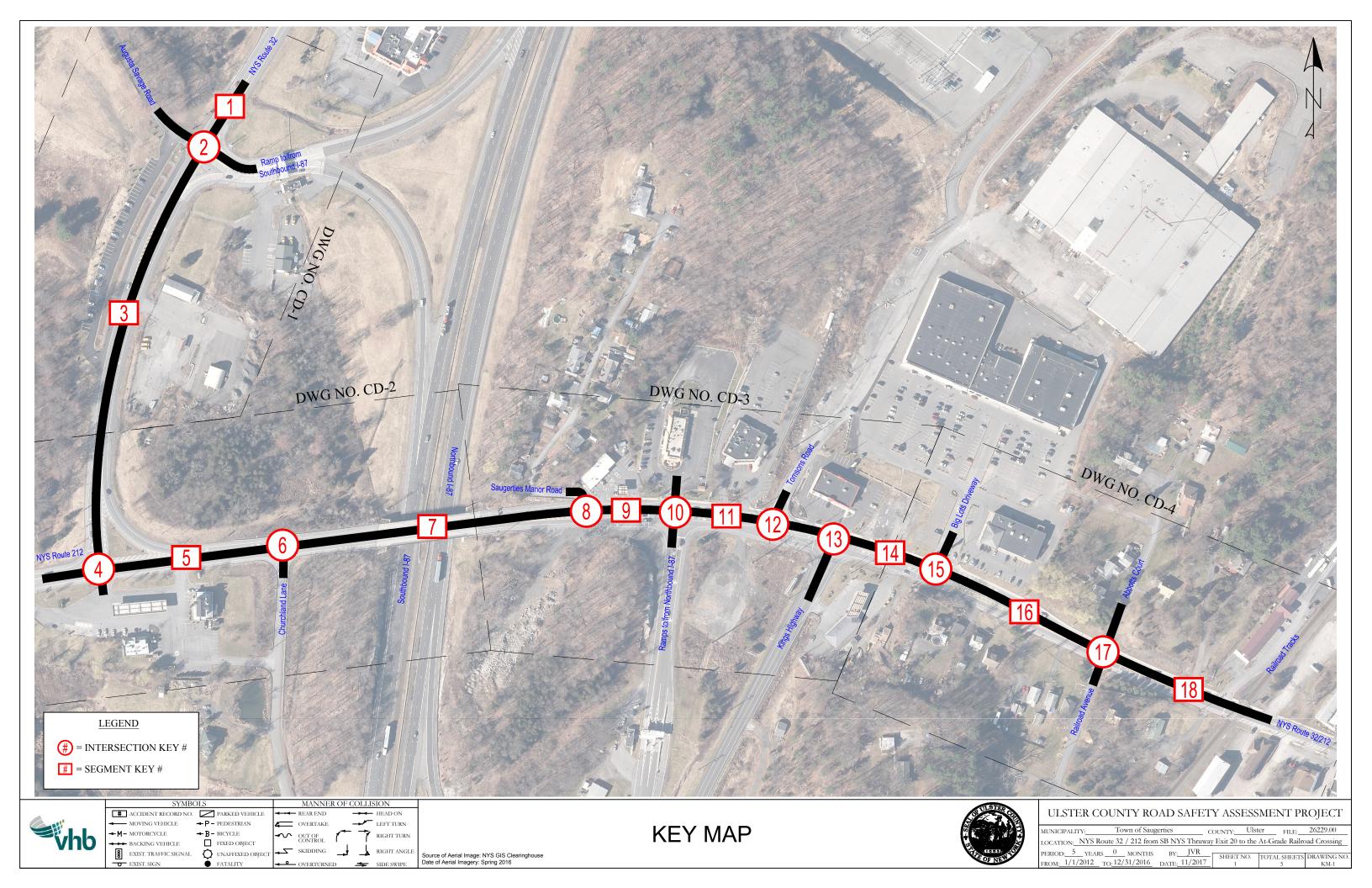
2 - Alcohol Involved	9 - Following Too Closely	16 - Prescription Medication	23 - Cell Phone (hands free)
3 - Backing Unsafely	10 - Illness	17 - Traffic Control Disregarded	24 - Other Electronic Device
4 - Driver Inattention	11 - Lost Consciousness	18 - Turning Improperly	25 - Outside Car Distraction
5 - Driver Inexperience	12 - Passenger Distraction	19 - Unsafe Speed	26 - Reation to Other Uninvolved Vehicle
6 - Drugs (illegal)	13 - Passing or Lane Usage Improper	20 - Unsafe Lane Changing	27 - Failure to Keep Right
7 - Failure to Yield Right of Way	14 - Pedestrian's/Bicyclist's Error/Confusion	21 - Fatigued/Drowsy	28 - Aggressive Driving/Road Rage
8 - Fell Asleep	15 - Physical Disability	22 - Cell Phone (hand held)	40 - Other Human

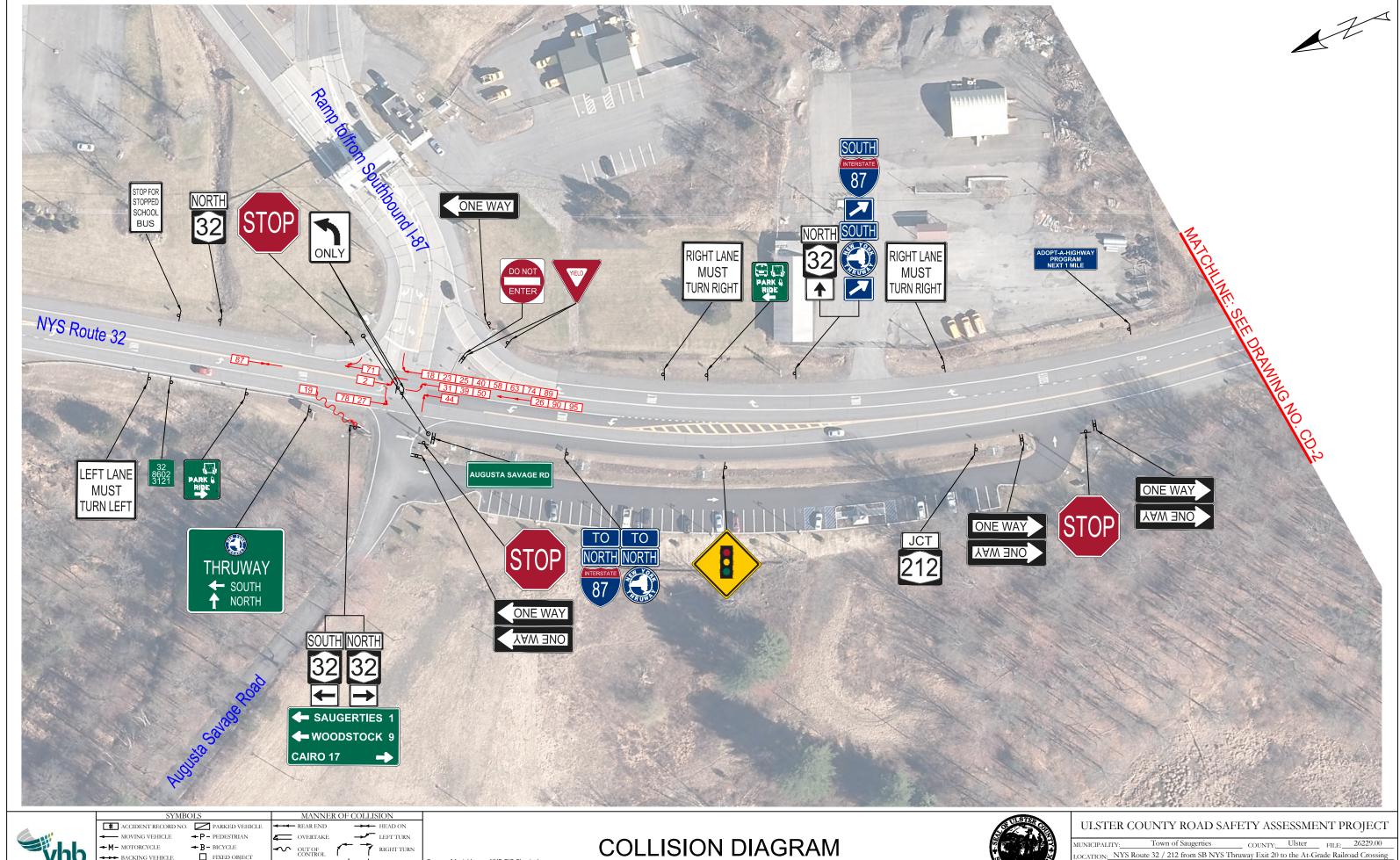
VEHICULAR

41 - Acceleration Defective	47 - Tire Failure/Inadequate	62 - Glare
42 - Brakes Defective	48 - Tow Hitch Defective	63 - Lane Marking Improper/Inadequate
43 - Headsignals Defective	49 - Windshield Inadequate	65 - Pavement Defective
44 - Other signals Defective	50 - Driverless/Runaway Vehicle	66 - Pavement Slippery
45 - Oversized Vehicle	60 - Other Vehicular	67 - Shoulders Improper/Non-Working
46 - Steering Failure	61 - Animal's Action	69 - View Obstructed/Limited

ENVIRONMENTAL

- 64 Obstruction/Debris Defective/Improper
- 68 Traffic Control Device





Source of Aerial Image: NYS GIS Clearinghouse Date of Aerial Imagery: Spring 2016 Date of Sign Inventory: November 14, 2017

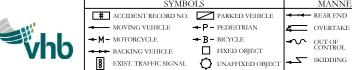
UNAFFIXED OBJECT



MUNICIPALITY:	Town of Saug	erties C	OUNTY: Ulst	er FILE:	26229.00
LOCATION: NYS R	oute 32 / 212 from	SB NYS Thruway	y Exit 20 to the	At-Grade Railro	oad Crossing
PERIOD: 5 YEAR	s 0 months	BY: JVR	SHEET NO.	TOTAL SHEETS	Inn i wm io vio
FROM: 1/1/2012	TO: 12/31/2016	DATE: 11/2017	SHEET NO.	TOTAL SHEETS	CD-1



COLLISION DIAGRAM



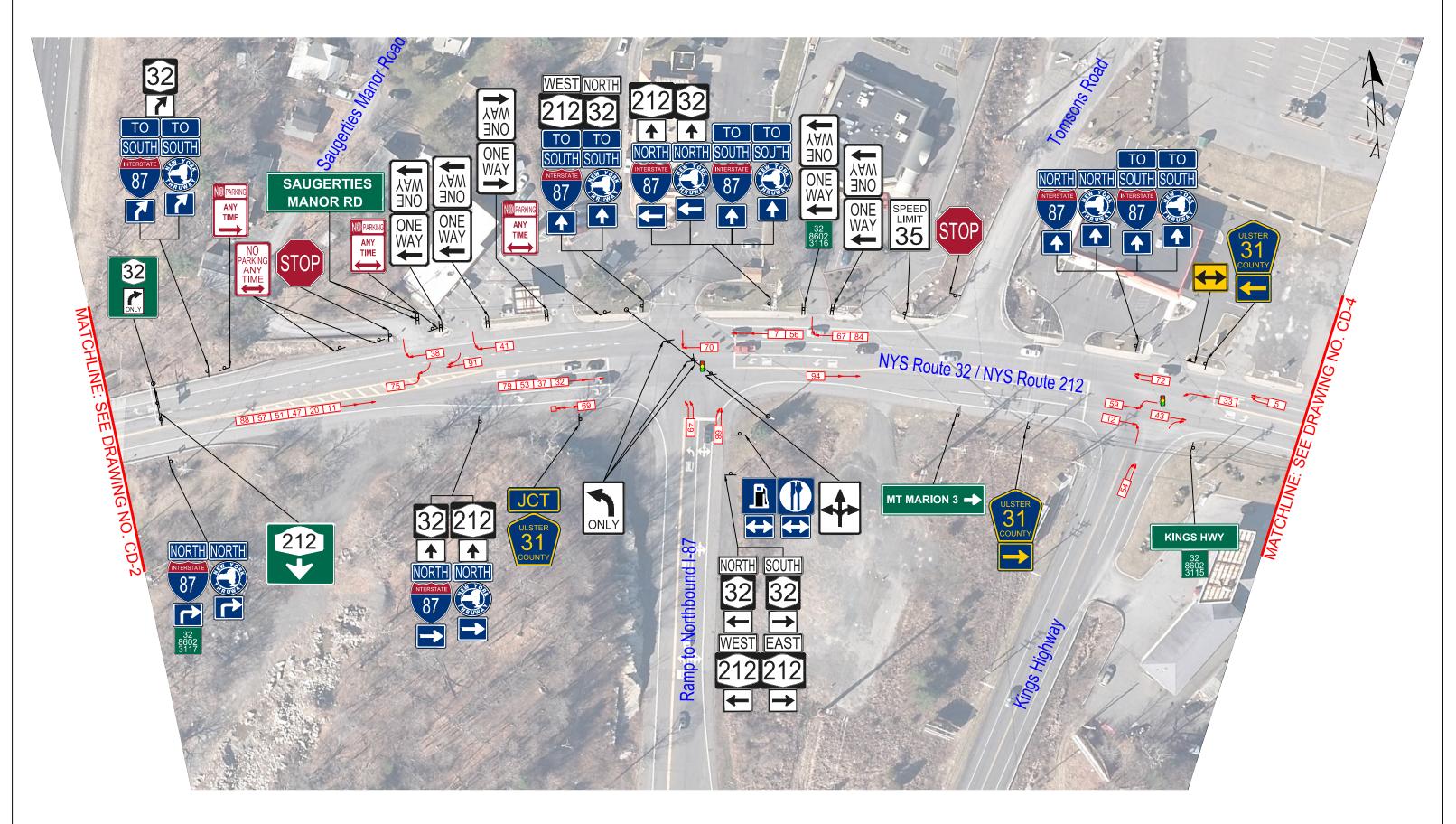
Source of Aerial Image: NYS GIS Clearinghouse Date of Aerial Imagery: Spring 2016 Date of Sign Inventory: November 14, 2017

RIGHT TURN



ULSTER COUNTY ROAD SAFETY ASSESSMENT PROJECT

						3
MUNICIPALITY:	Town of Sauger	ties	_ COUNTY:_	Ulster	FILE:	26229.00
LOCATION: NYS R	oute 32 / 212 from S	SB NYS Thr	uway Exit 20	to the At-G	rade Railr	oad Crossing
PERIOD: 5 YEAR	s 0 MONTHS	BY: JVR	— SHEET	NO. TOTA	AL SHEETS	DRAWING NO.







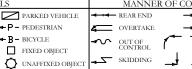
8 EXIST. TRAFFIC SIGNAL













RIGHT TURN

Source of Aerial Image: NYS GIS Clearinghouse Date of Aerial Imagery: Spring 2016 Date of Sign Inventory: November 14, 2017






ULSTER COUNTY ROAD SAFETY ASSESSMENT PROJECT

MUNICIPALITY: Town of Saugerties (COUNTY: Ulst	er FILE:	26229.00
LOCATION: NYS Route 32 / 212 from SB NYS Thruwa	y Exit 20 to the	At-Grade Railro	oad Crossing_
PERIOD: 5 YEARS 0 MONTHS BY: JVR	SHEET NO	TOTAL CHEETE	DRAWING NO.
FROM: 1/1/2012 TO: 12/31/2016 DATE: 11/2017	4	5	CD-3









OUT OF CONTROL

RIGHT TURN

Source of Aerial Image: NYS GIS Clearinghouse Date of Aerial Imagery: Spring 2016 Date of Sign Inventory: November 14, 2017

COLLISION DIAGRAM



i de la companya de				3
MUNICIPALITY: Town of Saugerties	COUNTY:	Ulster	FILE:	26229.00
LOCATION: NYS Route 32 / 212 from SB NYS Thru				
PERIOD: 5 YEARS 0 MONTHS BY: JVR	OTT PER	10 mom.		DD LWWD 10 NO
1/1/2012 12/21/2016 11/20	SHEET	NO. TOTA	L SHEETS	DRAWING NO.